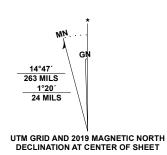


...FWS National Wetlands Inventory 1985 - 2004

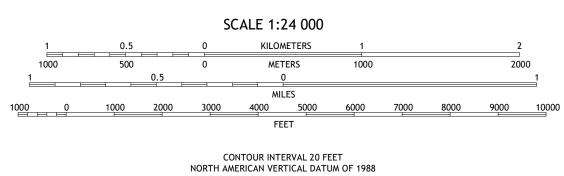
Wetlands....



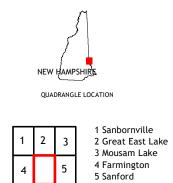
U.S. National Grid 100,000 - m Square ID

CJ

Grid Zone Designation



This map was produced to conform with the National Geospatial Program US Topo Product Standard.



ADJOINING QUADRANGLES

6 Baxter Lake 7 Rochester

8 Somersworth



