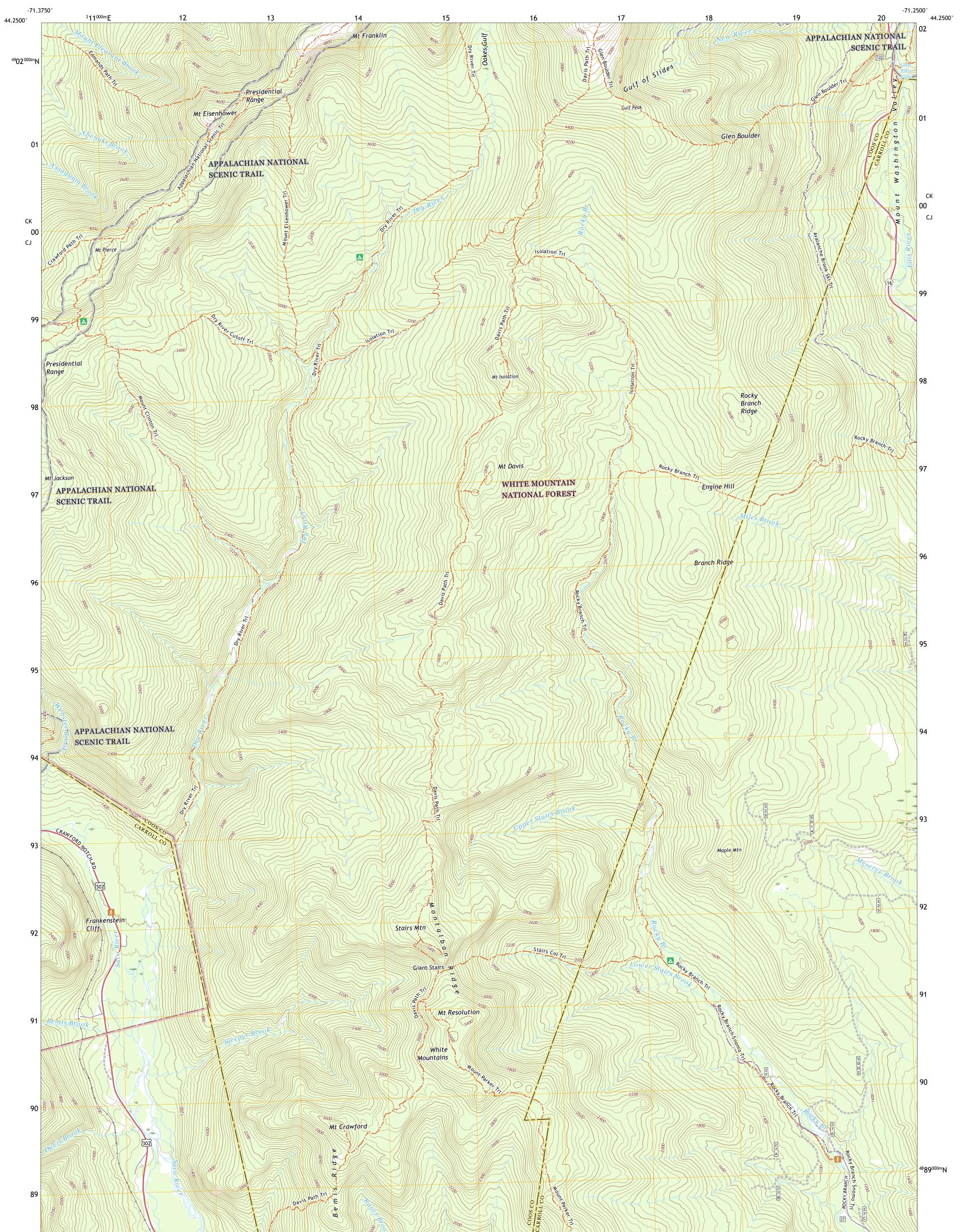
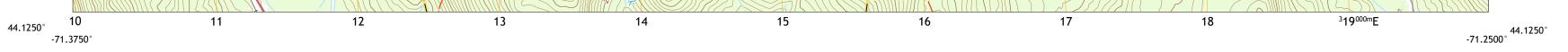




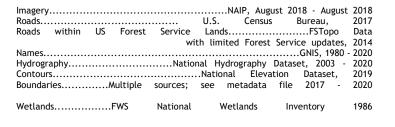
USEST SEPARCE USEST SEPARCE

STAIRS MOUNTAIN QUADRANGLE NEW HAMPSHIRE 7.5-MINUTE SERIES





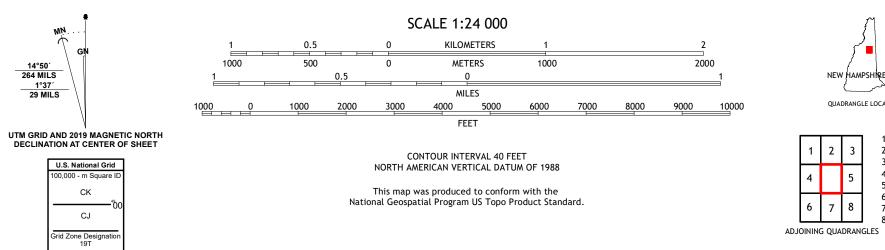
Produced by the United States Geological Survey North American Datum of 1983 (NAD83) World Geodetic System of 1984 (WGS84). Projection and 1 000-meter grid:Universal Transverse Mercator, Zone 19T This map is not a legal document. Boundaries may be generalized for this map scale. Private lands within government reservations may not be shown. Obtain permission before entering private lands.



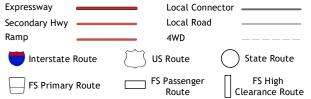
WN.

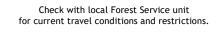
14°50′ 264 MILS

1°37′ 29 MILS









NEW HAMPSH

23

6 7 8

4

5

QUADRANGLE LOCATION

1 Mount Dartmouth

2 Mount Washington

4 Crawford Notch

3 Carter Dome

6 Mount Carrigain 7 Bartlett

8 North Conway West

5 Jackson

STAIRS MOUNTAIN, NH

2021

NSN. 7 6 4 3 0 1 6 3 8 2 3 0 2 NGA REF NO. US GS X 2 4 K 4 2 8 2 9