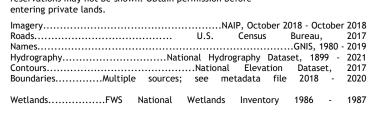

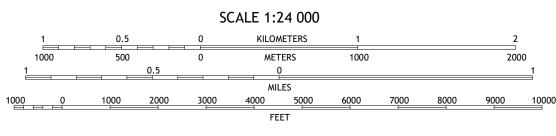



Produced by the United States Geological Survey North American Datum of 1983 (NAD83) World Geodetic System of 1984 (WGS84). Projection and 1 000-meter grid:Universal Transverse Mercator, Zone 18T This map is not a legal document. Boundaries may be generalized for this map scale. Private lands within government reservations may not be shown. Obtain permission before entering private lands.

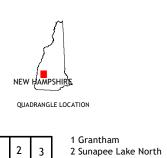






This map was produced to conform with the National Geospatial Program US Topo Product Standard.





ADJOINING QUADRANGLES

3 New London

6 East Lempster 7 Washington

8 Hillsboro Upper Village

4 Newport 5 Bradford



