


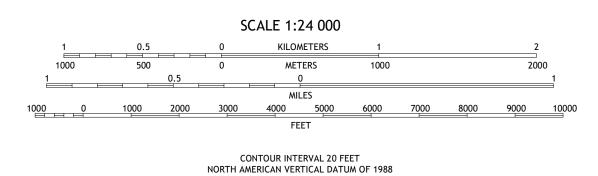
Wetlands...

..FWS National Wetlands Inventory 1985 - 1986

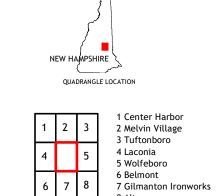


CJ

Grid Zone Designation



This map was produced to conform with the National Geospatial Program US Topo Product Standard.



ADJOINING QUADRANGLES

8 Alton

