


..FWS National Wetlands Inventory 1985 - 1995

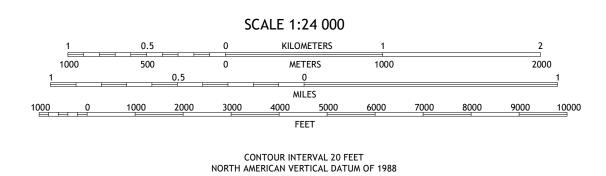
Wetlands....



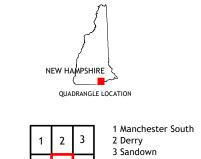
U.S. National Grid 100,000 - m Square ID

СН

Grid Zone Designation



This map was produced to conform with the National Geospatial Program US Topo Product Standard.



ADJOINING QUADRANGLES

4 Nashua North 5 Salem Depot

6 Nashua South

7 Lowell

8 Lawrence



