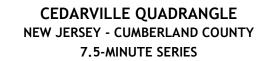
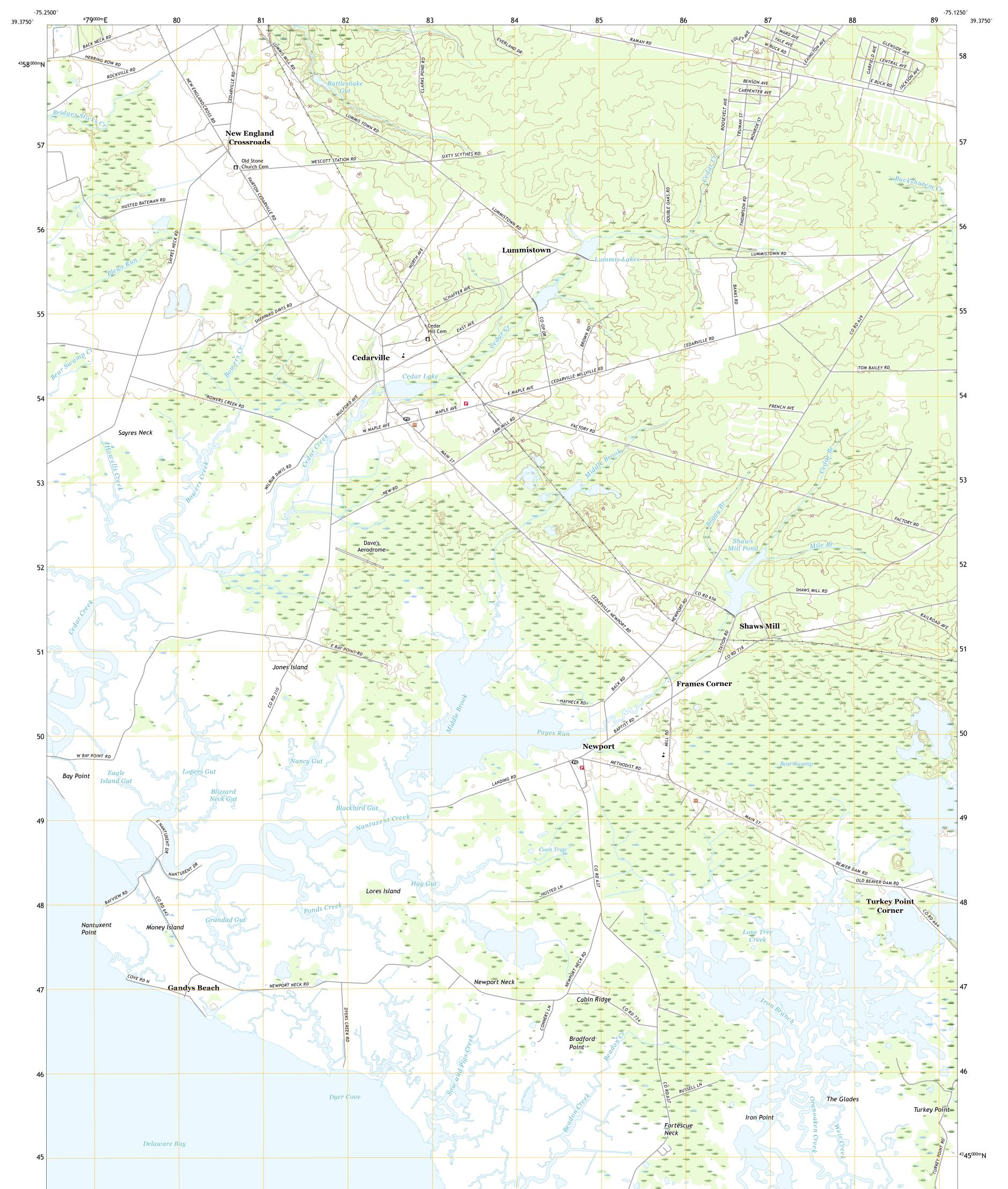


## U.S. DEPARTMENT OF THE INTERIOR U.S. GEOLOGICAL SURVEY









Produced by the United States Geological Survey North American Datum of 1983 (NAD83) World Geodetic System of 1984 (WGS84). Projection and 1 000-meter grid:Universal Transverse Mercator, Zone 18S This map is not a legal document. Boundaries may be generalized for this map scale. Private lands within government reservations may not be shown. Obtain permission before entering private lands.

 Imagery......NAIP, July 2015 - September 2015

 Roads......U.S.
 Census
 Bureau, 2016

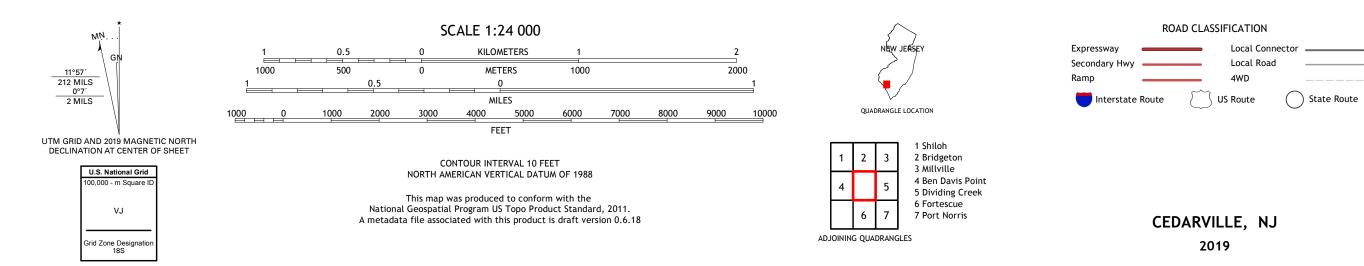
 Names......GNIS, 1979 - 2019

 Hydrography.....National
 Hydrography Dataset, 1899 - 2018

 Contours....National
 Elevation
 Dataset, 2013

 Boundaries.....Nultiple
 sources; see
 metadata
 file
 2017 - 2018

 Wetlands......FWS
 National
 Wetlands
 Inventory
 2007



## NSN. 7 6 4 3 0 1 6 3 8 2 3 6 8 NGA REF NO. US GS X 2 4 K 7 8 7 5