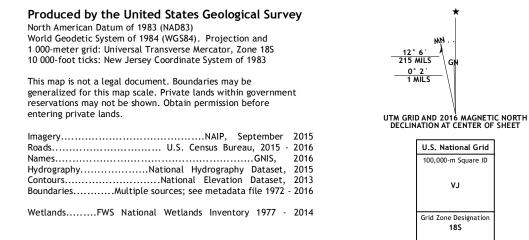


39°30'

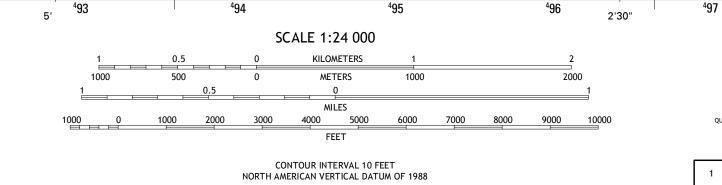
75°07'30"



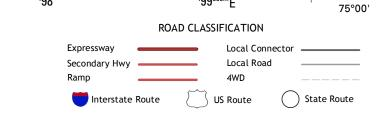
320 000 FEET

⁴92

⁴90



This map was produced to conform with the National Geospatial Program US Topo Product Standard, 2011. A metadata file associated with this product is draft version 0.6.19



499000m E



JERSEY;

QUADRANGLE LOCATION

بر 🕨

⁴98

NEWFIELD, NJ 2016