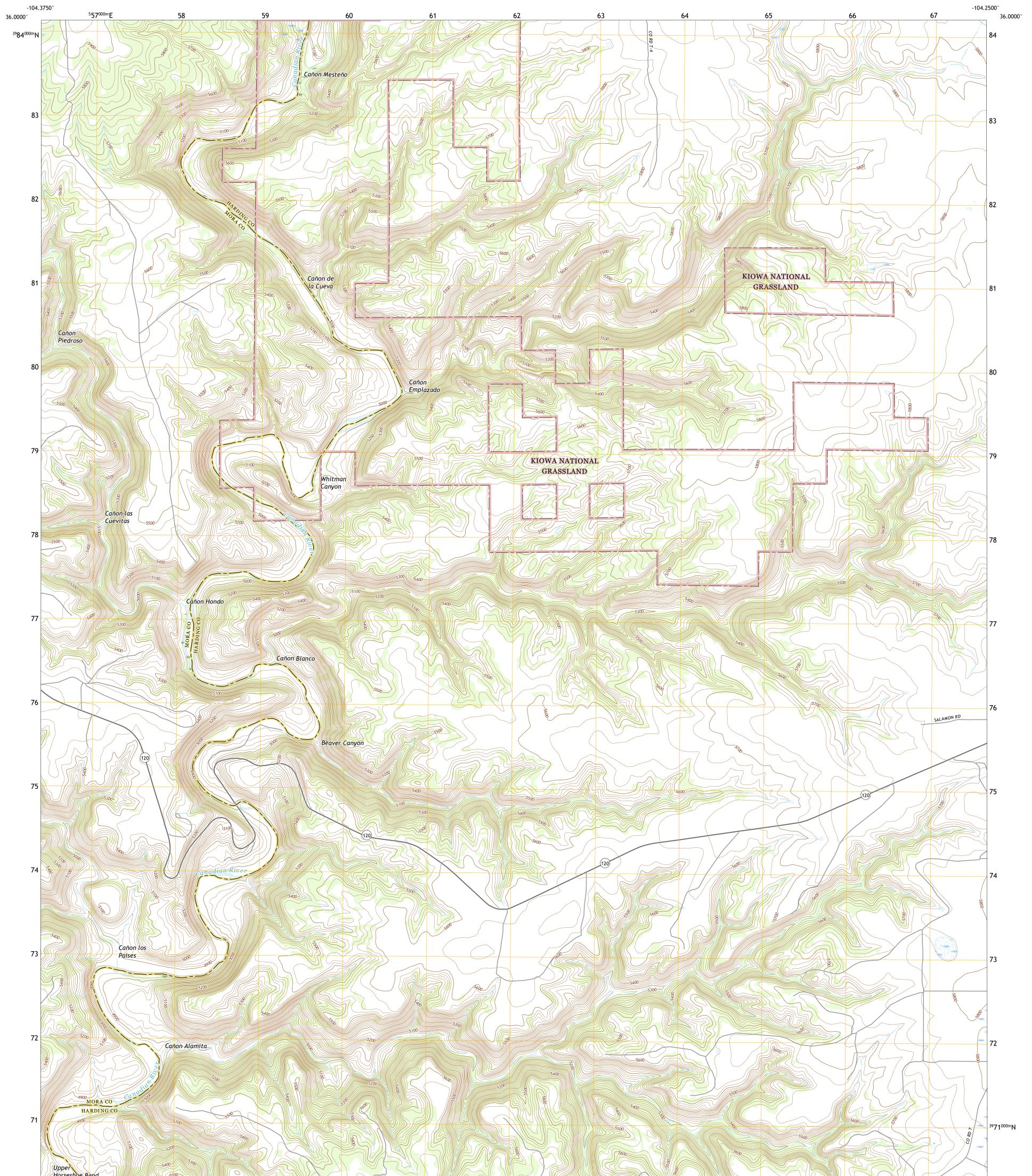


U.S. DEPARTMENT OF THE INTERIOR U.S. GEOLOGICAL SURVEY



USEST SEPARCE USEST SEPARCE

BEAVER CANYON QUADRANGLE NEW MEXICO 7.5-MINUTE SERIES





Produced by the United States Geological Survey North American Datum of 1983 (NAD83) World Geodetic System of 1984 (WGS84). Projection and 1 000-meter grid:Universal Transverse Mercator, Zone 13S MN k ĢN This map is not a legal document. Boundaries may be generalized for this map scale. Private lands within government reservations may not be shown. Obtain permission before 0°24′ 7 MILS entering private lands.

 Imagery......NAIP, May 2016 - August 2016

 Roads......NAIP, May 2016 - August 2016

 Roads......U.S. Census Bureau, 2016

 Roads within US Forest Service Lands.......FSTopo Data

 with limited Forest Service updates, 2016

 Names......GNIS, 1980 - 2013

 Hydrography.....National Hydrography Dataset, 1899 - 2019

 Contours.....National Elevation Dataset, 2001

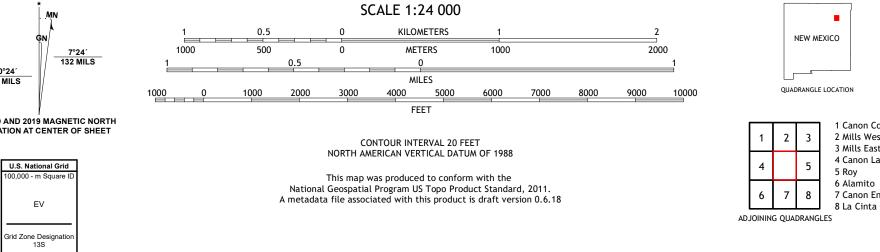
 Boundaries.....Multiple sources; see metadata file 2017 - 2018


 Public Land Survey System......BLM, 2019

 Wetlands.....FWS National Wetlands Inventory 2009

UTM GRID AND 2019 MAGNETIC NORTH DECLINATION AT CENTER OF SHEET U.S. National Grid 100,000 - m Square ID

EV





NSN. 76430163824K2922