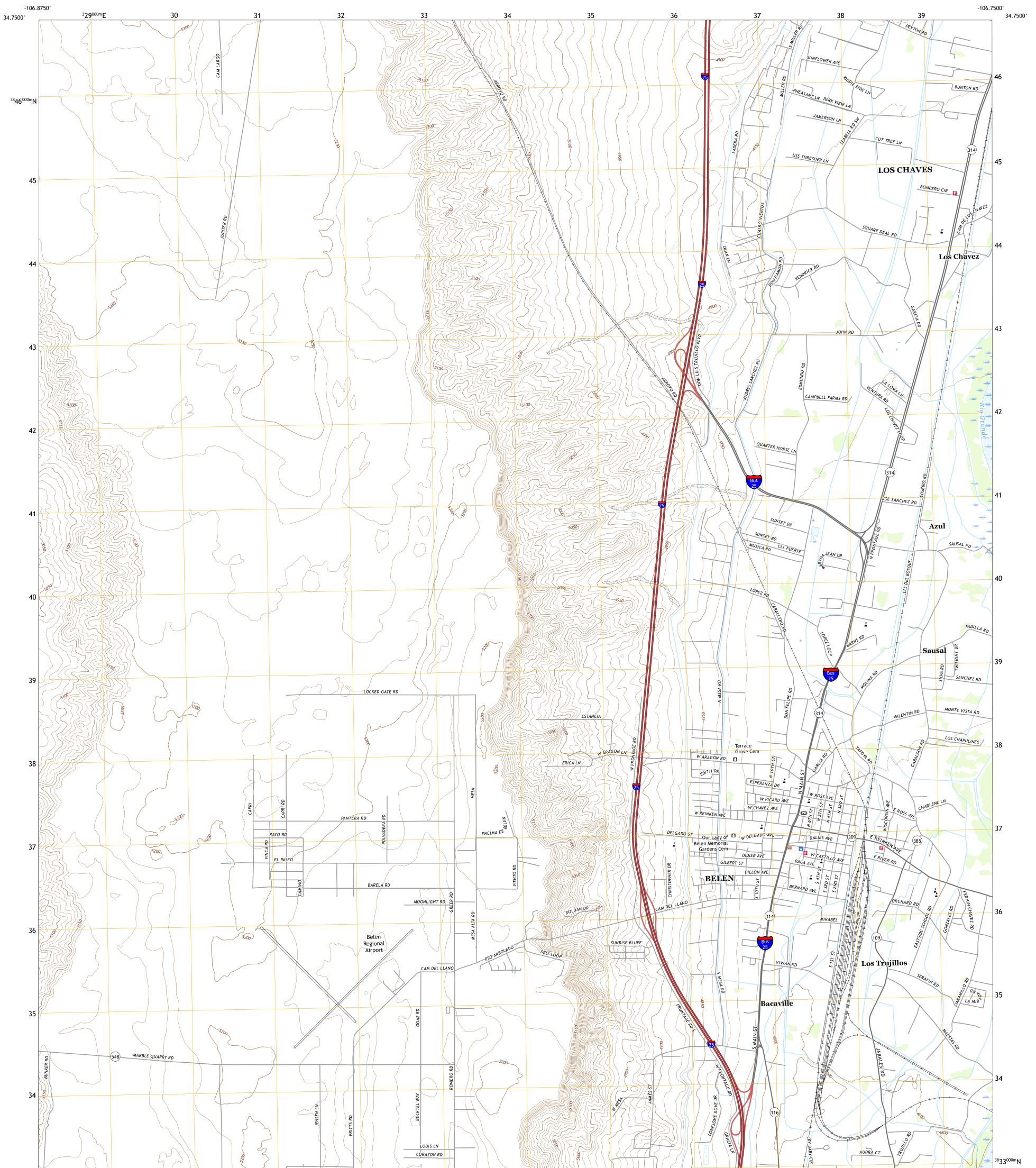



U.S. DEPARTMENT OF THE INTERIOR U.S. GEOLOGICAL SURVEY



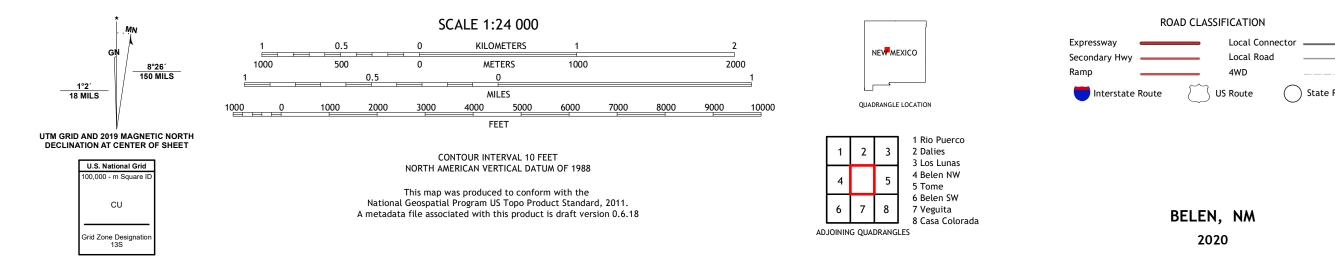
BELEN QUADRANGLE NEW MEXICO - VALENCIA COUNTY 7.5-MINUTE SERIES





Produced by the United States Geological Survey North American Datum of 1983 (NAD83) World Geodetic System of 1984 (WGS84). Projection and 1 000-meter grid: Universal Transverse Mercator, Zone 13S This map is not a legal document. Boundaries may be generalized for this map scale. Private lands within government reservations may not be shown. Obtain permission before entering private lands.

......NAIP, June 2016 - August 2016 U.S. Census Bureau, 2016GNIS, 1980 - 2019 Imagery.... Roads..... GNIS, 1980 - 2019 GNIS, 1980 - 2019 Contours.....National Hydrography Dataset, 2002 - 2019 Contours.....Nultiple sources; see metadata file 2017 - 2018 Public Land Survey System......BLM, 2019 Wetlands......BLM, 2019



NSN. 76430163824K3099

State Route