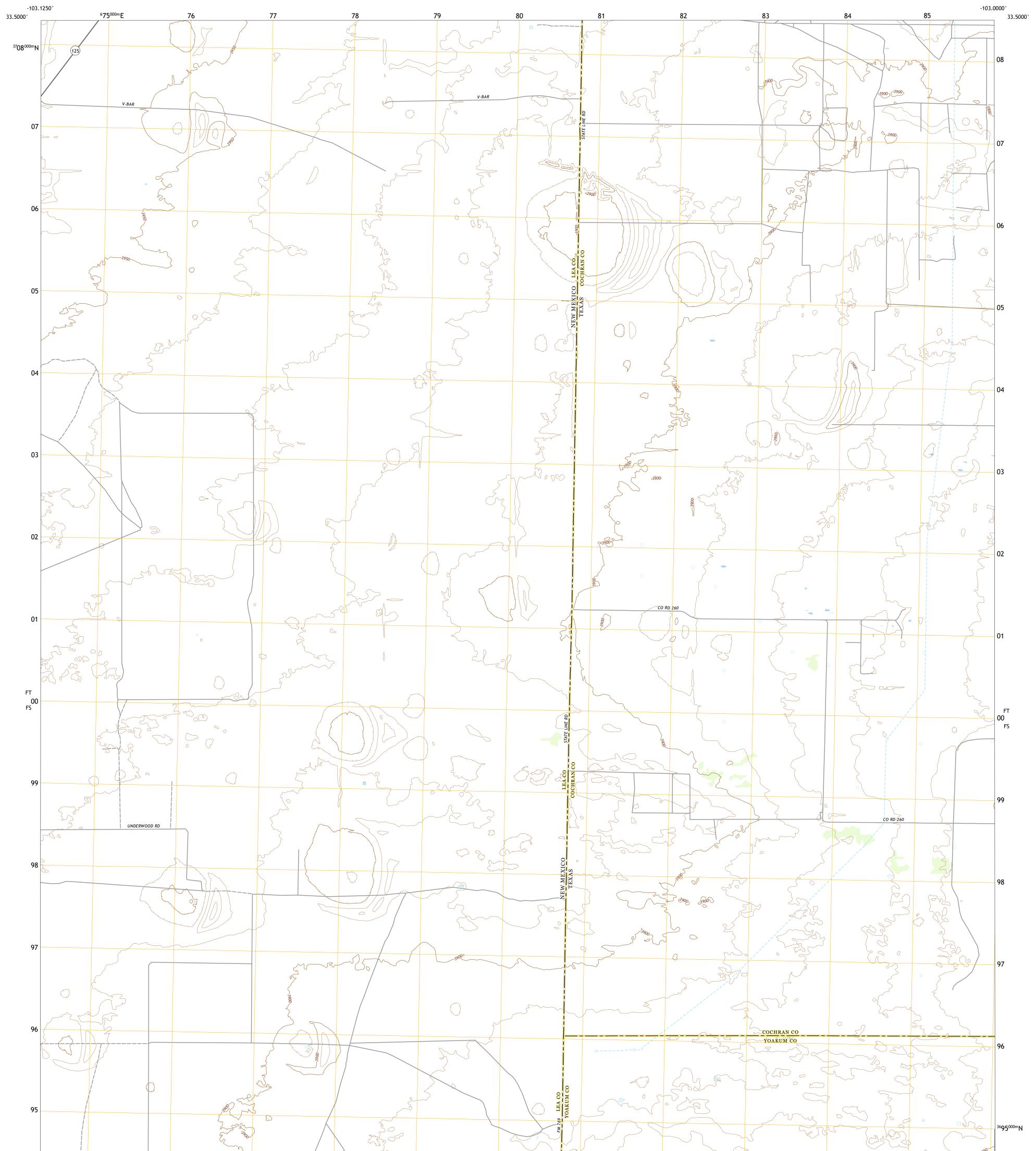
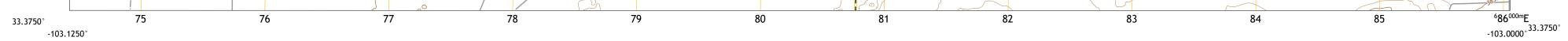
The National Map US Topo BRONCO NE QUADRANGLE NEW MEXICO - TEXAS 7.5-MINUTE SERIES

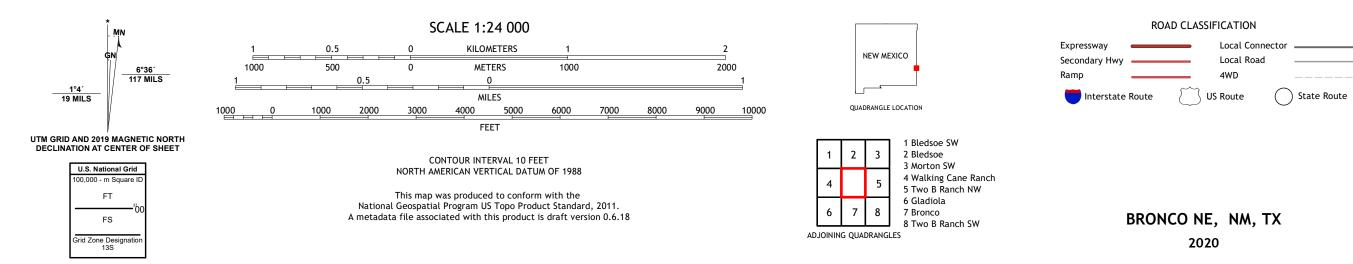




Produced by the United States Geological Survey North American Datum of 1983 (NAD83) World Geodetic System of 1984 (WGS84). Projection and 1 000-meter grid:Universal Transverse Mercator, Zone 13S This map is not a legal document. Boundaries may be generalized for this map scale. Private lands within government reservations may not be shown. Obtain permission before entering private lands.

Science for a changing world

U.S. DEPARTMENT OF THE INTERIOR U.S. GEOLOGICAL SURVEY



## NSN. 7 6 4 3 0 1 6 3 8 2 6 9 8 NGA REF NO. US GS X 2 4 K 5 5 9 7