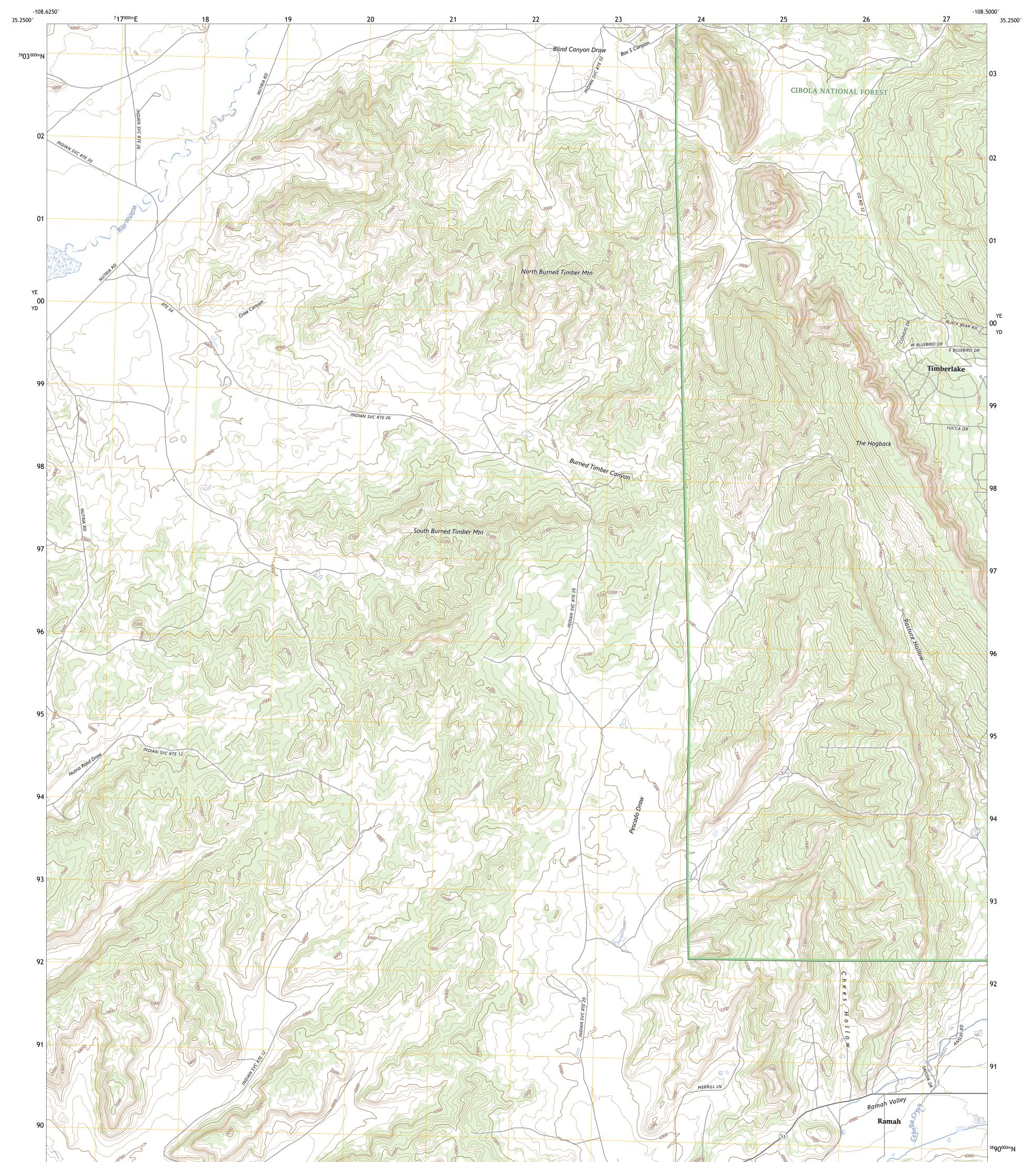


## U.S. DEPARTMENT OF THE INTERIOR U.S. GEOLOGICAL SURVEY



RUEST SERVES

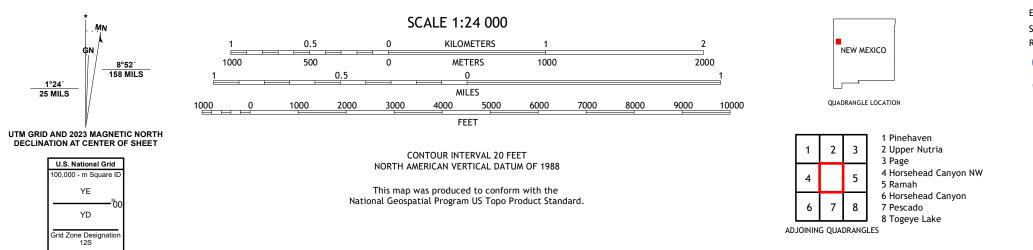
BURNED TIMBER CANYON QUADRANGLE NEW MEXICO - MCKINLEY COUNTY 7.5-MINUTE SERIES



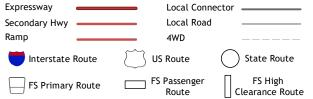


Produced by the United States Geological Survey North American Datum of 1983 (NAD83) World Geodetic System of 1984 (WGS84). Projection and 1 000-meter grid:Universal Transverse Mercator, Zone 12S This map is not a legal document. Boundaries may be generalized for this map scale. Private lands within government reservations may not be shown. Obtain permission before entering private lands.

Imagery......NAIP, May 2020 - May 2020 Roads......NAIP, May 2020 - May 2020 Roads......NAIP, May 2020 - May 2020 Roads within US Forest Service Lands.......FSTopo Data with limited Forest Service updates, 2013 Names.......GNIS, 1980 - 2023 Hydrography......National Hydrography Dataset, 2002 - 2022 Contours......National Elevation Dataset, 2021 Boundaries......Multiple sources; see metadata file 2017 - 2022 Public Land Survey System......BLM, 2019 Wetlands......BLM, 2019



ROAD CLASSIFICATION



Check with local Forest Service unit for current travel conditions and restrictions.

BURNED TIMBER CANYON, NM

2023