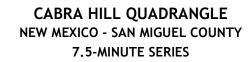
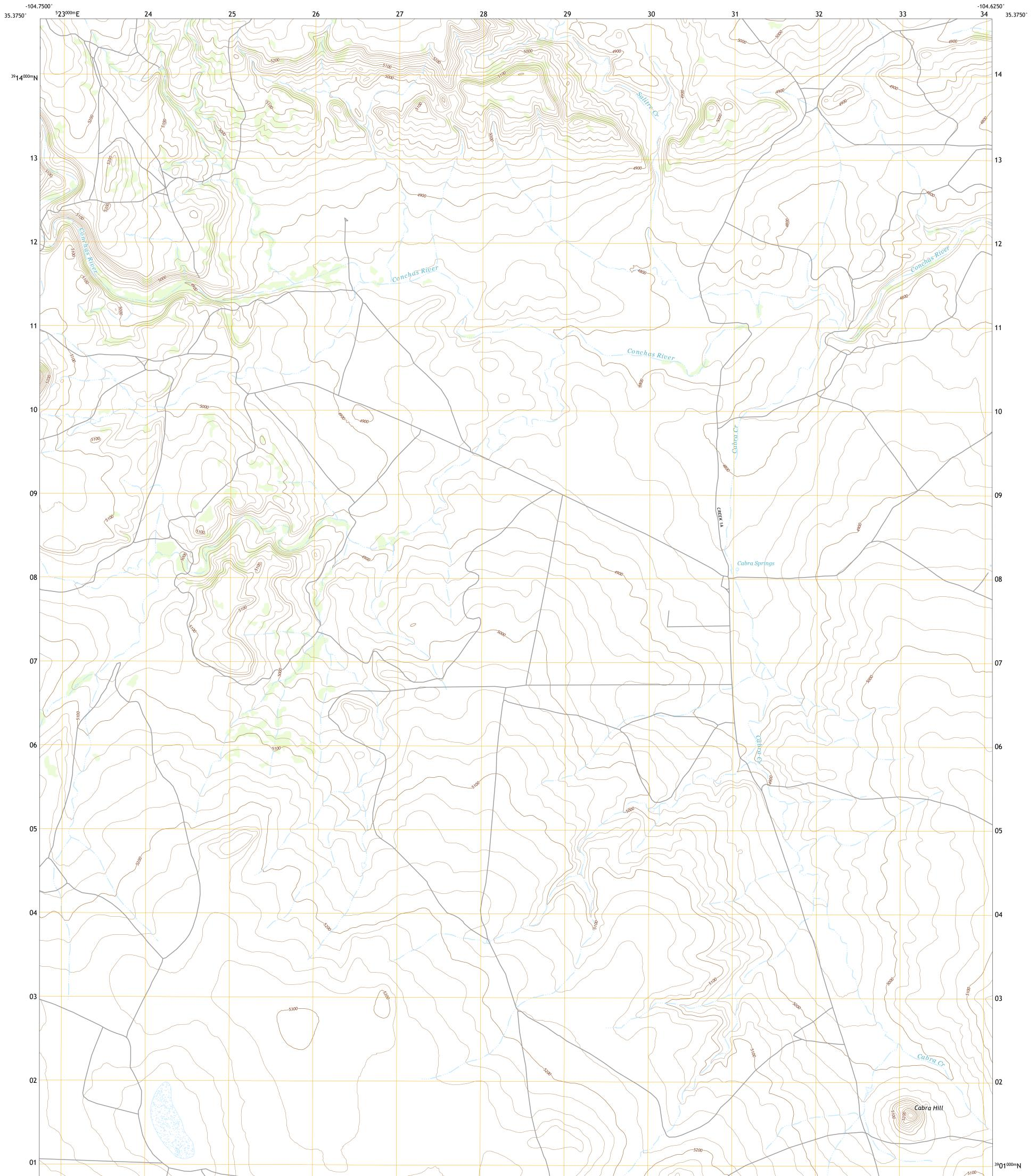


U.S. DEPARTMENT OF THE INTERIOR U.S. GEOLOGICAL SURVEY



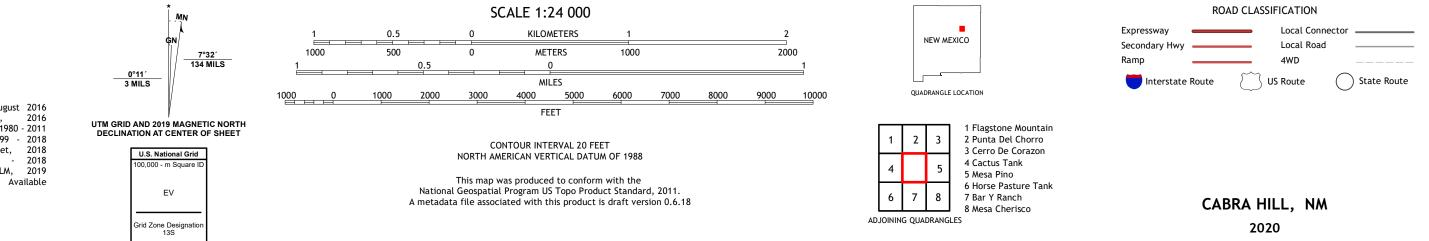






Produced by the United States Geological Survey North American Datum of 1983 (NAD83) World Geodetic System of 1984 (WGS84). Projection and 1 000-meter grid:Universal Transverse Mercator, Zone 135 This map is not a legal document. Boundaries may be generalized for this map scale. Private lands within government reservations may not be shown. Obtain permission before entering private lands.

Imagery......NAIP, May 2016 - August 2016 Roads......ORIS, 1980 - 2011 Names......GNIS, 1980 - 2011 Hydrography......GNIS, 1980 - 2018 Contours.....National Hydrography Dataset, 1899 - 2018 Contours.....National Elevation Dataset, 2018 Boundaries.....Multiple sources; see metadata file 2017 - 2018 Public Land Survey System......BLM, 2019 Wetlands.....BKS National Wetlands Inventory Not Available



NSN. 7 6 4 3 0 1 6 3 8 2 7 3 3 NGA REF NO. US GSX24K6598