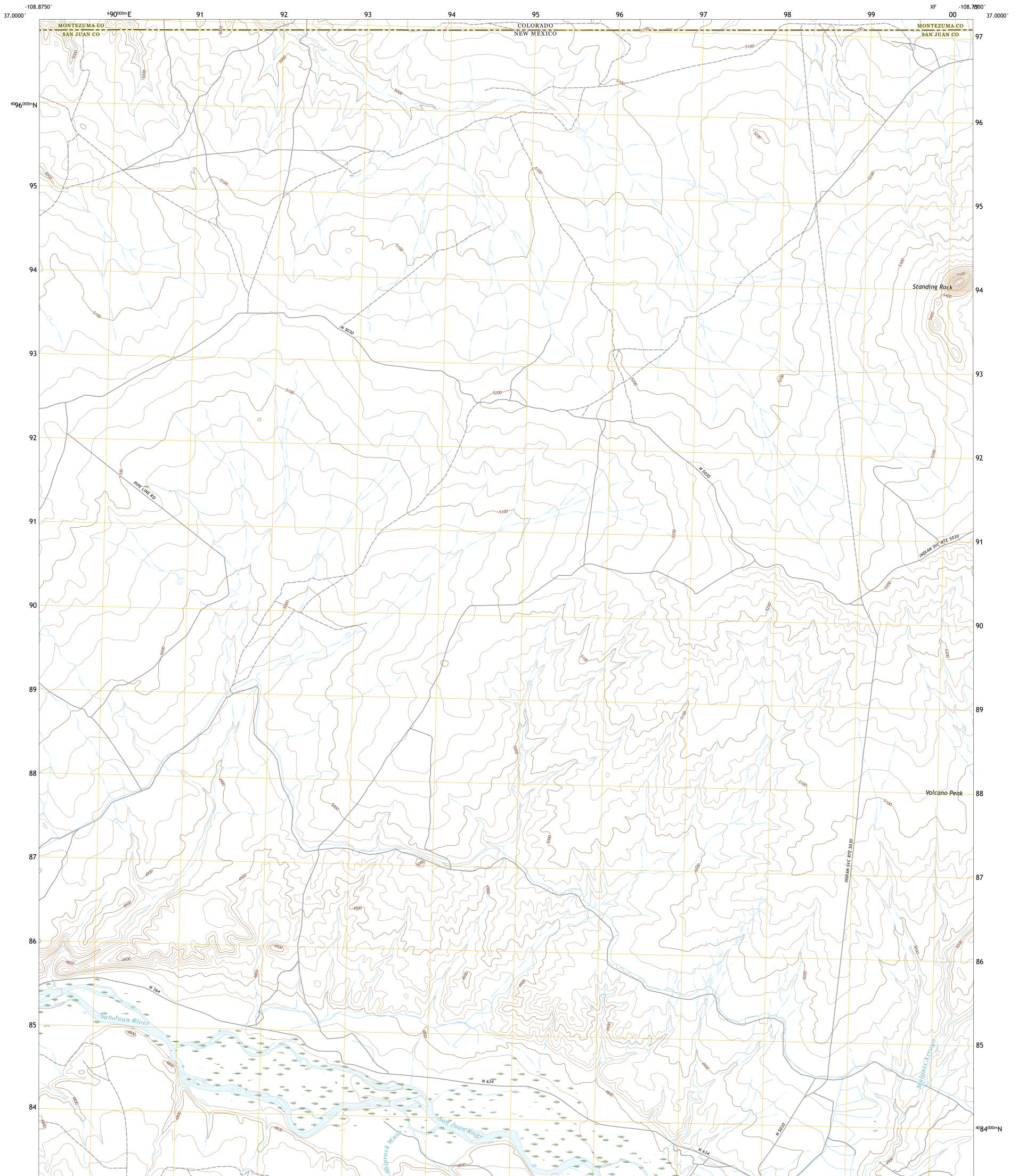
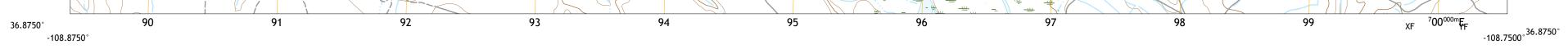


U.S. DEPARTMENT OF THE INTERIOR U.S. GEOLOGICAL SURVEY



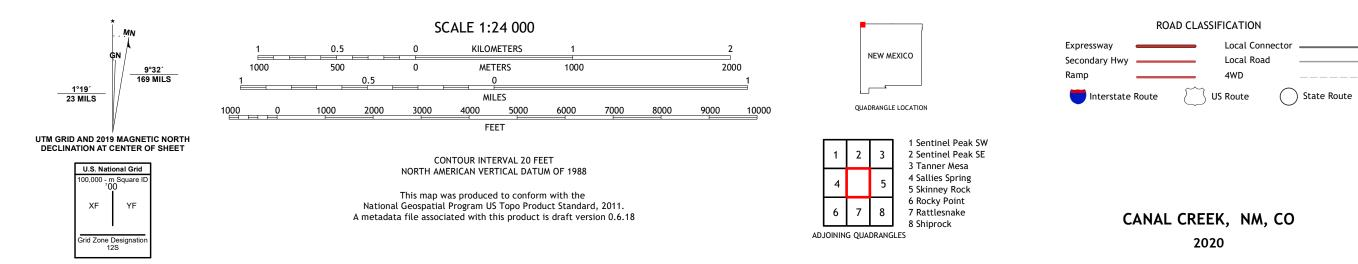
CANAL CREEK QUADRANGLE NEW MEXICO - COLORADO 7.5-MINUTE SERIES





Produced by the United States Geological Survey North American Datum of 1983 (NAD83) World Geodetic System of 1984 (WGS84). Projection and 1 000-meter grid:Universal Transverse Mercator, Zone 125 This map is not a legal document. Boundaries may be generalized for this map scale. Private lands within government reservations may not be shown. Obtain permission before entering private lands.

Imagery......NAIP, May 2016 - January 2018 Roads......U.S. Census Bureau, 2016 Names......GNIS, 1992 - 2011 Hydrography.....National Hydrography Dataset, 1899 - 2019 Contours.....National Elevation Dataset, 2000 Boundaries......Multiple sources; see metadata file 2017 - 2018 Public Land Survey System.....BLM, 2018 - 2019 Public Land Survey System.......BLR, 2019 - 2019 Wetlands......FWS National Wetlands Inventory 2005 - 2009



NSN. 7 6 4 3 0 1 6 3 8 2 7 5 1 NGA REF NO. US GS X 2 4 K 7 0 0 9
