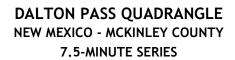
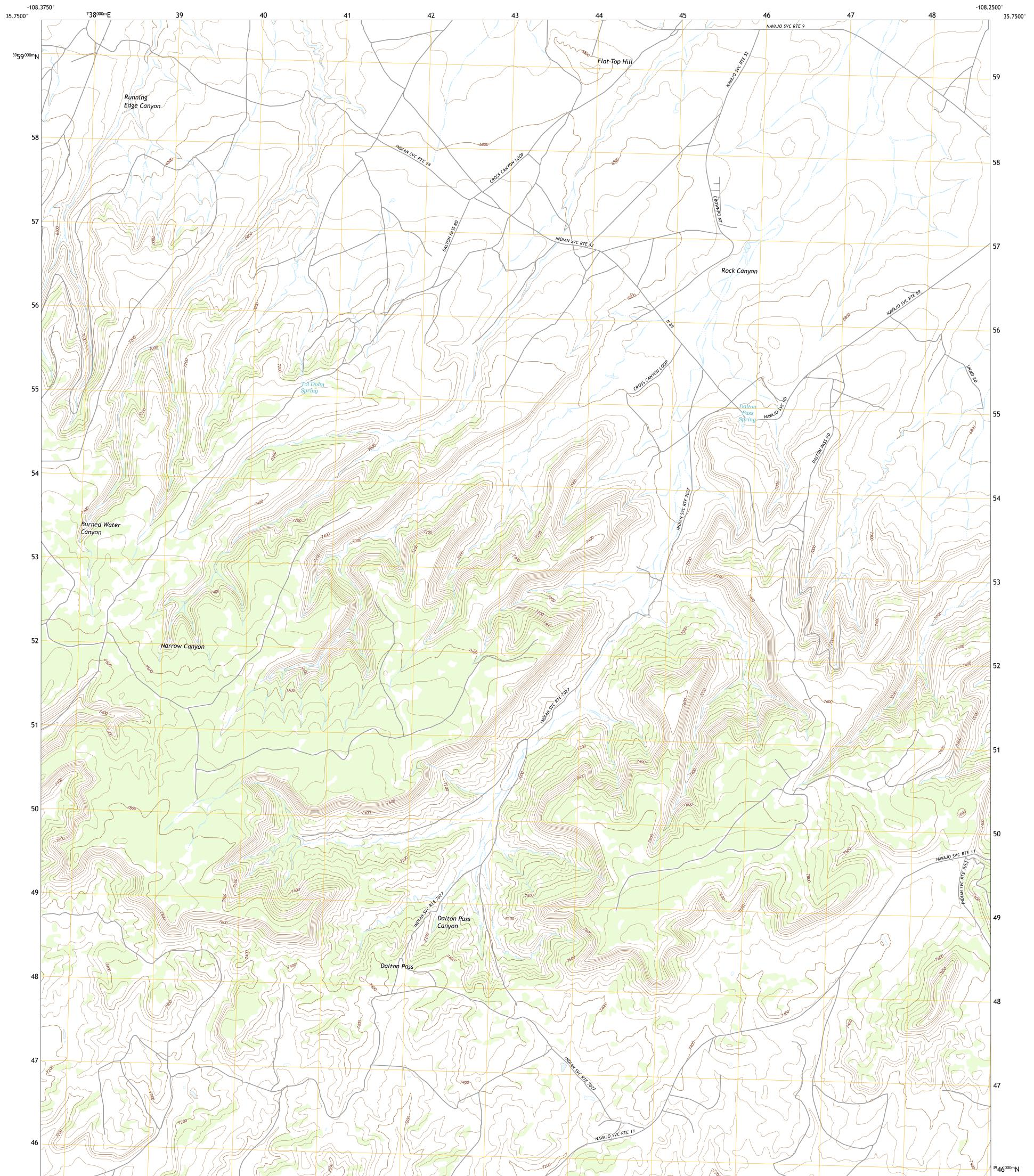


## U.S. DEPARTMENT OF THE INTERIOR U.S. GEOLOGICAL SURVEY



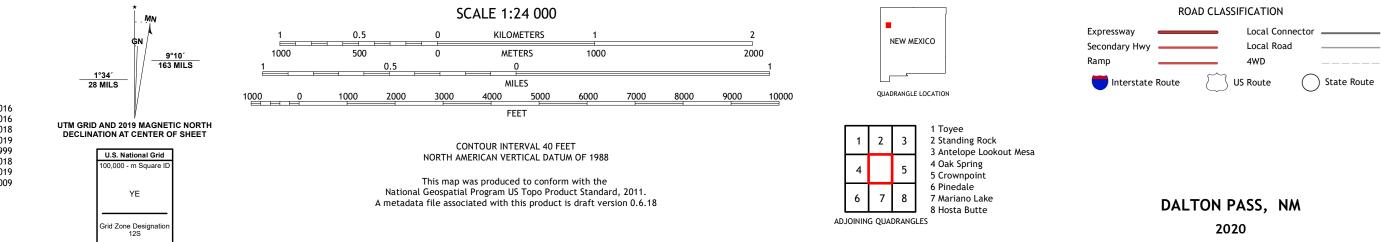






Produced by the United States Geological Survey North American Datum of 1983 (NAD83) World Geodetic System of 1984 (WGS84). Projection and 1 000-meter grid:Universal Transverse Mercator, Zone 12S This map is not a legal document. Boundaries may be generalized for this map scale. Private lands within government reservations may not be shown. Obtain permission before entering private lands.

Imagery......NAIP, May 2016 - August 2016 Roads......ORIS, 1980 - 2018 Hydrography......GNIS, 1980 - 2018 Hydrography......National Hydrography Dataset, 2002 - 2019 Contours.....National Elevation Dataset, 1999 Boundaries.....Multiple sources; see metadata file 2017 - 2018 Public Land Survey System......BLM, 2019 Wetlands......BLM, 2009



## NSN. 7 6 4 3 0 1 6 3 8 2 9 8 1 NGA REF NO. US GS X 2 4 K 1 1 2 5 1