


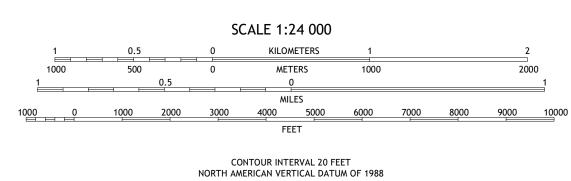
35.2500°



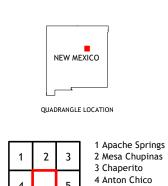
DV

DU

Grid Zone Designation



This map was produced to conform with the National Geospatial Program US Topo Product Standard, 2011. A metadata file associated with this product is draft version 0.6.18



ADJOINING QUADRANGLES

5 Pedro Miguel Peak

6 Mesa Palo Amarillo 7 Thompson Ranch 8 Mesita De Guadalupe



35.2500°