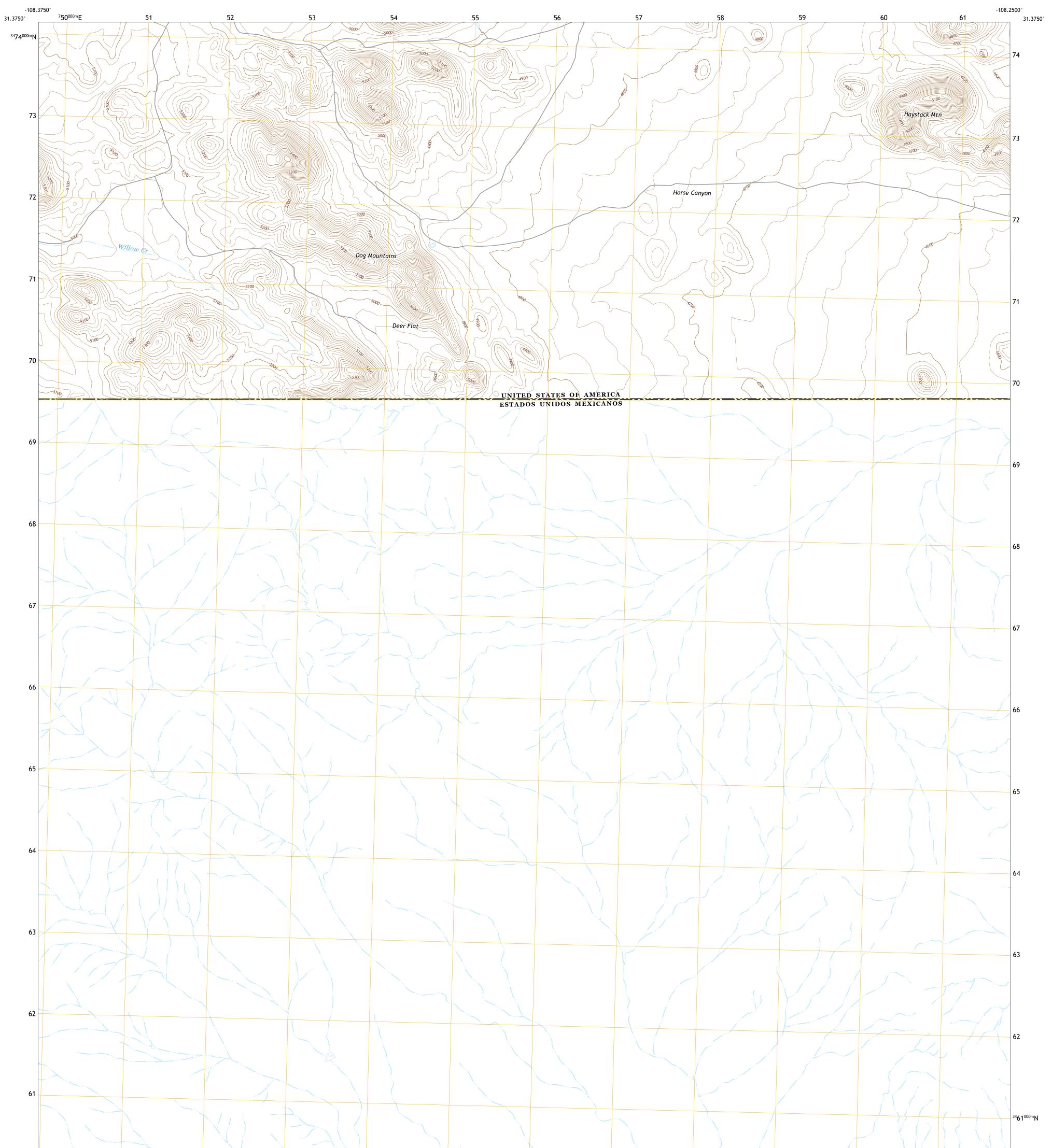



## U.S. DEPARTMENT OF THE INTERIOR U.S. GEOLOGICAL SURVEY



DOG MOUNTAINS QUADRANGLE NEW MEXICO - HIDALGO COUNTY 7.5-MINUTE SERIES





Produced by the United States Geological Survey North American Datum of 1983 (NAD83) World Geodetic System of 1984 (WGS84). Projection and 1 000-meter grid:Universal Transverse Mercator, Zone 12R This map is not a legal document. Boundaries may be generalized for this map scale. Private lands within government reservations may not be shown. Obtain permission before entering private lands.

 Imagery......NAIP, June 2016 - August 2016

 Roads......NAIP, June 2016 - August 2016

 Roads......Naioal U.S. Census Bureau, 2016

 Names......GNIS, 1980 - 1992

 Hydrography......Say

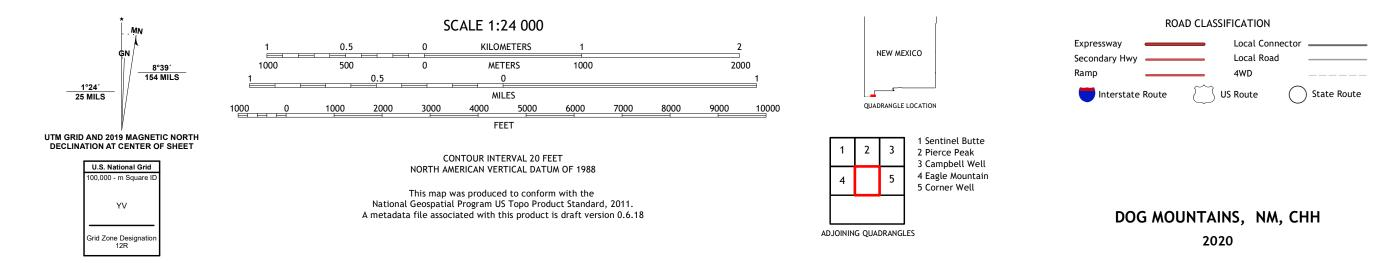
 National Hydrography Dataset, 2002 - 2018

 Contours.....National Elevation Dataset, 2008

 Boundaries......Multiple sources; see metadata file 2017 - 2018

 Public Land Survey System.......BLM, 2019

 Wetlands......FWS National Wetlands Inventory Not Available



## NSN. 7 6 4 3 0 1 6 3 8 3 0 1 9 NGA REF NO. US GS X 2 4 K 1 2 4 5 8