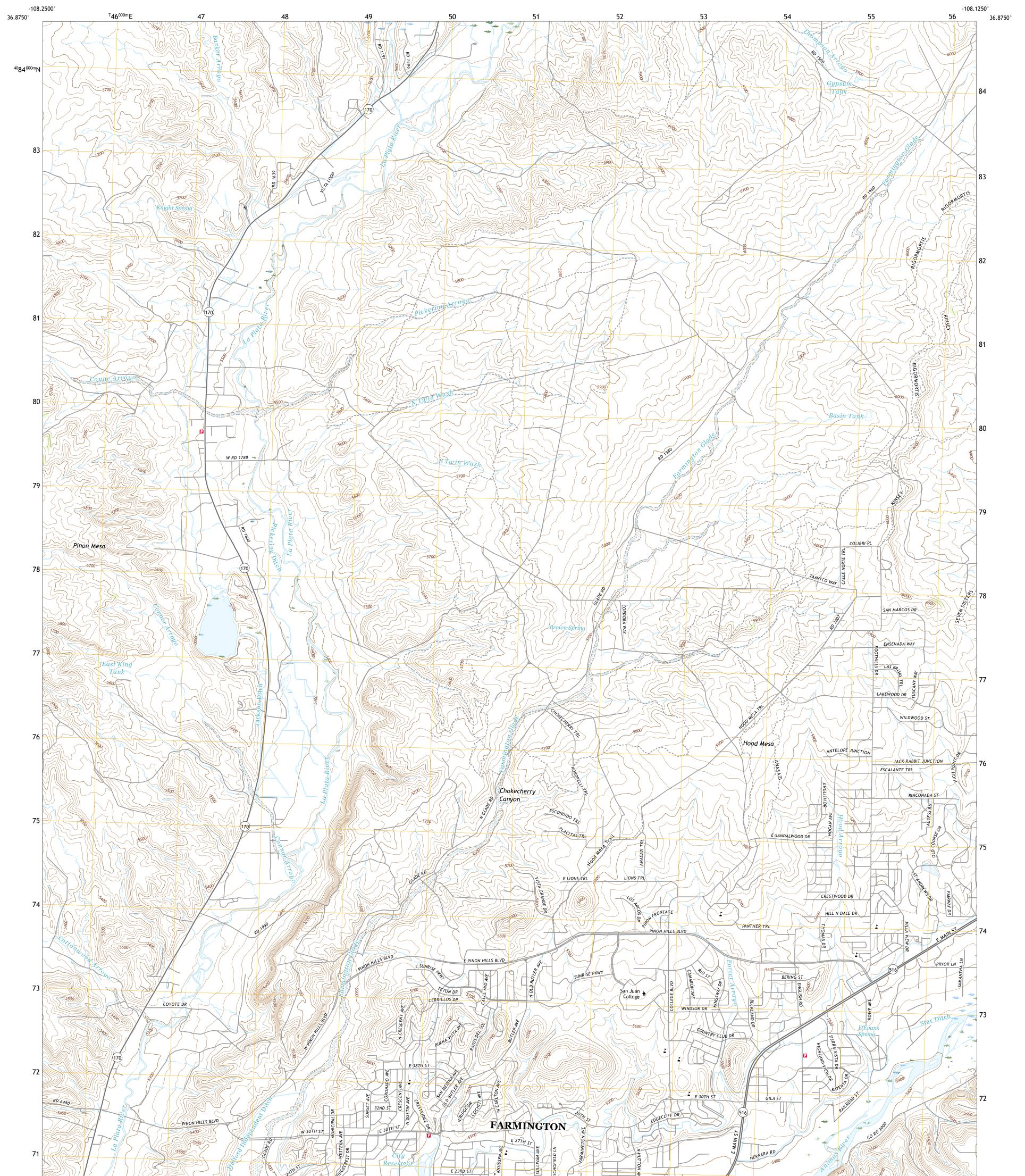
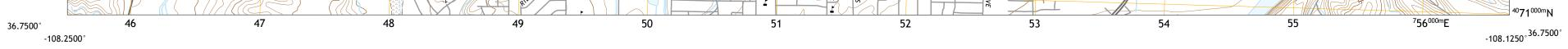


U.S. DEPARTMENT OF THE INTERIOR U.S. GEOLOGICAL SURVEY



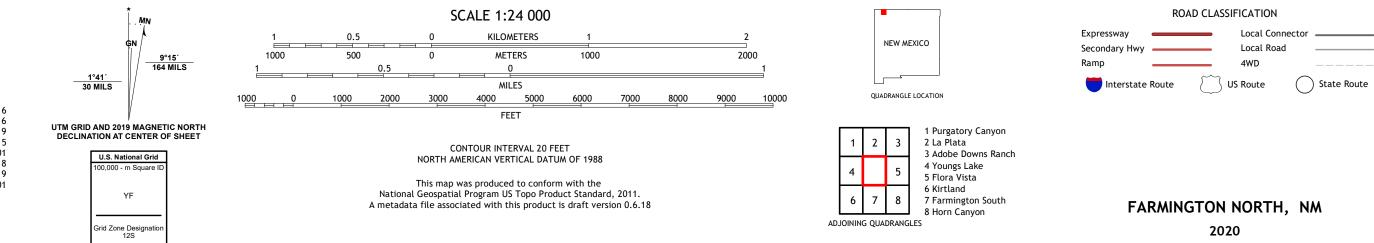
FARMINGTON NORTH QUADRANGLE NEW MEXICO - SAN JUAN COUNTY 7.5-MINUTE SERIES





Produced by the United States Geological Survey North American Datum of 1983 (NAD83) World Geodetic System of 1984 (WGS84). Projection and 1 000-meter grid:Universal Transverse Mercator, Zone 12S This map is not a legal document. Boundaries may be generalized for this map scale. Private lands within government reservations may not be shown. Obtain permission before entering private lands.

Imagery......NAIP, May 2016 - August 2016 Roads......NAIP, May 2016 - August 2016 Names.......GNIS, 1980 - 2019 Hydrography......GNIS, 1980 - 2019 Hydrography......National Hydrography Dataset, 2015 Contours.....National Elevation Dataset, 2001 Boundaries......Multiple sources; see metadata file 2017 - 2018 Public Land Survey System......BLM, 2019 Wetlands......BLM, 2001



NSN. 7 6 4 3 0 1 6 3 8 3 1 0 4 NGA REF NO. US GSX 2 4 K 1 5 0 3 7