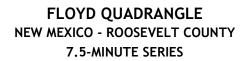
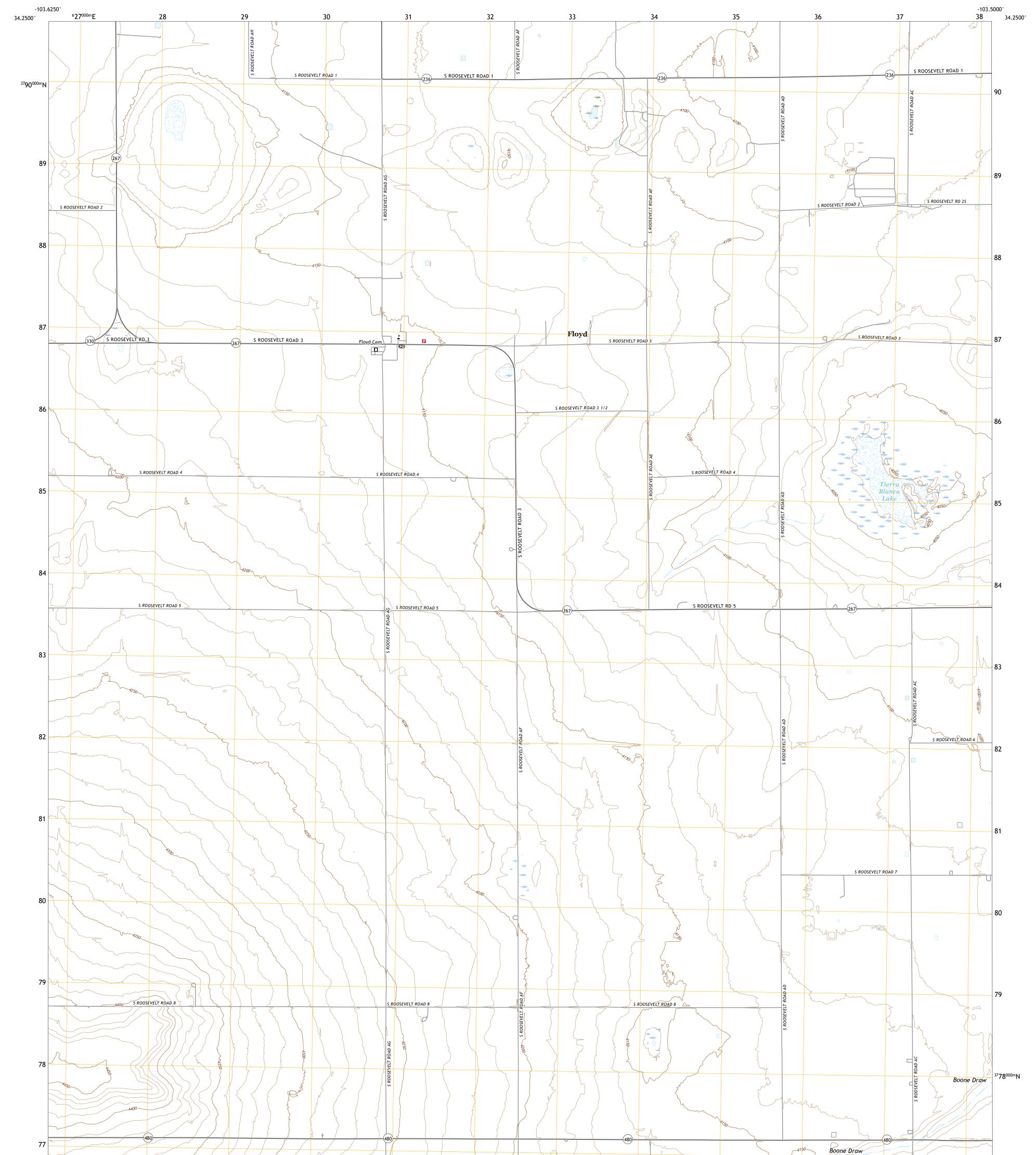


U.S. DEPARTMENT OF THE INTERIOR U.S. GEOLOGICAL SURVEY









Produced by the United States Geological Survey North American Datum of 1983 (NAD83) World Geodetic System of 1984 (WGS84). Projection and 1 000-meter grid:Universal Transverse Mercator, Zone 13S This map is not a legal document. Boundaries may be generalized for this map scale. Private lands within government reservations may not be shown. Obtain permission before entering private lands.

Imagery.... Roads..... Names.....NAIP, June 2016 - August 2016 U.S. Census Bureau, 2016GNIS, 1980 - 2019

 Names......GNN, 1980 - 2019

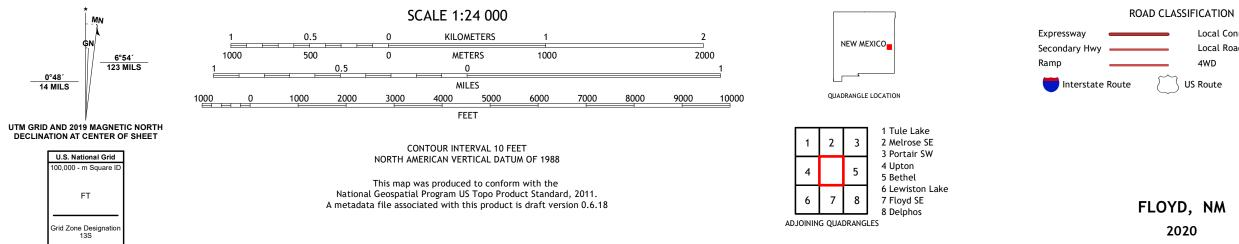
 Hydrography.....National Hydrography Dataset, 2004 - 2018

 Contours.....National Elevation Dataset, 2017

 Boundaries.....Multiple sources; see metadata file 2017 - 2018

 Public Land Survey System......BLM, 2019

 Wetlands......FWS National Wetlands Inventory 2003 - 2005



Local Connector Local Road 4WD US Route State Route

NSN. 7 6 4 3 0 1 6 3 8 3 1 2 6 NGA REF NO. US GSX 2 4 K 1 5 6 5 5