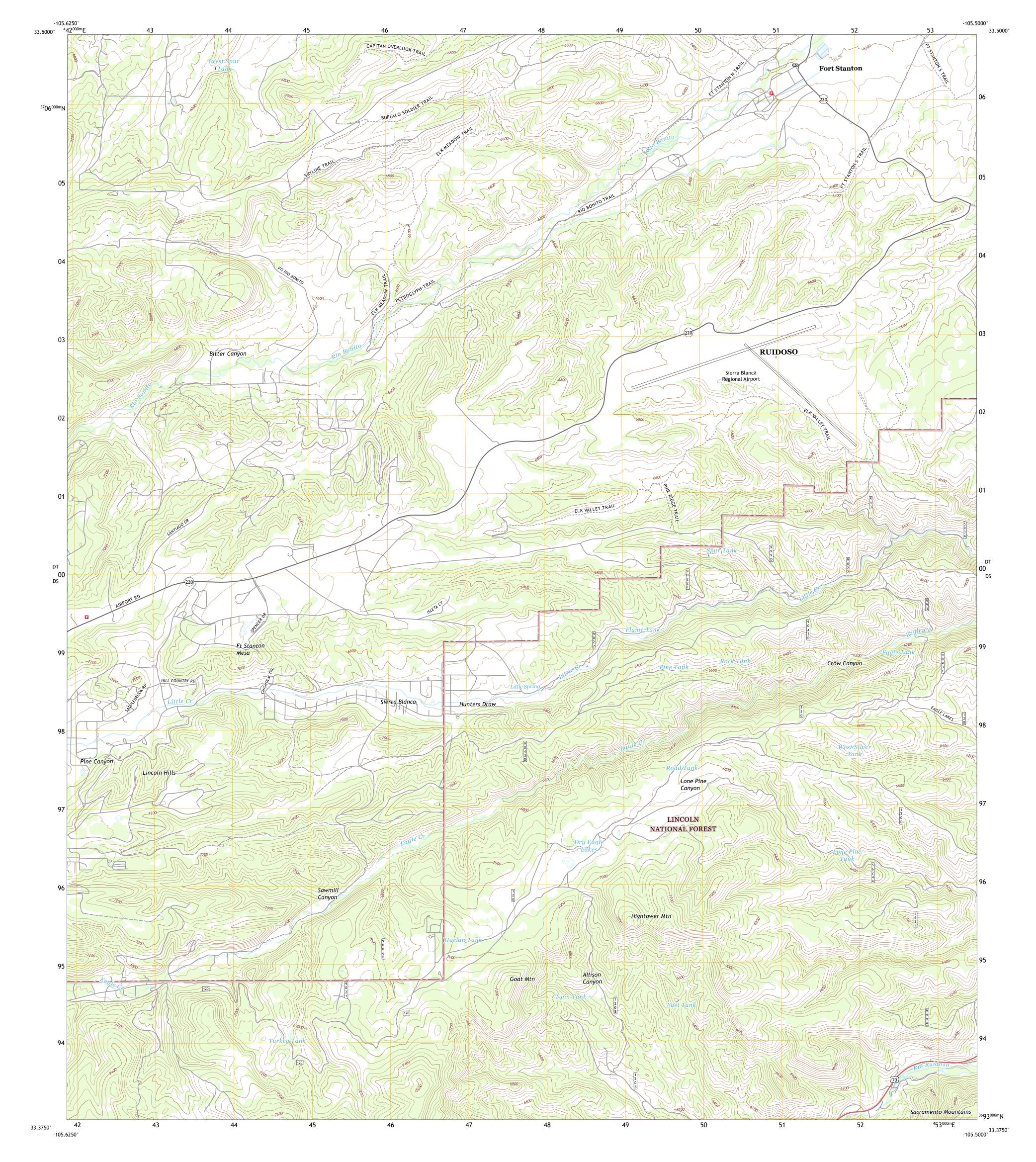


U.S. DEPARTMENT OF THE INTERIOR U.S. GEOLOGICAL SURVEY



USEST SEPARCE USEST SEPARCE

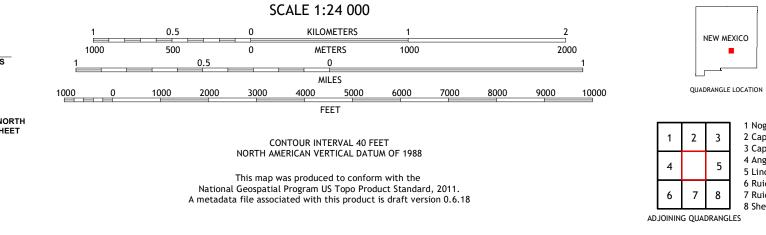
FORT STANTON QUADRANGLE NEW MEXICO - LINCOLN COUNTY 7.5-MINUTE SERIES

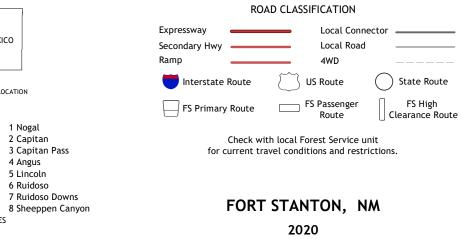


Produced by the United States Geological Survey North American Datum of 1983 (NAD83) MN World Geodetic System of 1984 (WGS84). Projection and 1 000-meter grid:Universal Transverse Mercator, Zone 13S GŅ 7°46′ 138 MILS 1000 This map is not a legal document. Boundaries may be generalized for this map scale. Private lands within government reservations may not be shown. Obtain permission before 0°19′ 6 MILS entering private lands. 1000 1000 Imagery......NAIP, May 2016 - August 2016 Roads.....U.S. Census Bureau, 2016 Roads within US Forest Service Lands......FSTopo Data with limited Forest Service updates, 2013 - 2016 Names.......GNIS, 1980 - 2019 UTM GRID AND 2019 MAGNETIC NORTH DECLINATION AT CENTER OF SHEET U.S. National Grid 100,000 - m Square ID DT

DS

Grid Zone Designat 13S





.

1 Nogal

2 Capitan

4 Angus

5 Lincoln

6 Ruidoso

NSN. 7 6 4 3 0 1 6 3 8 3 1 3 8 NGA REF NO. US GS X 2 4 K 1 6 0 0 9