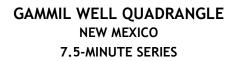
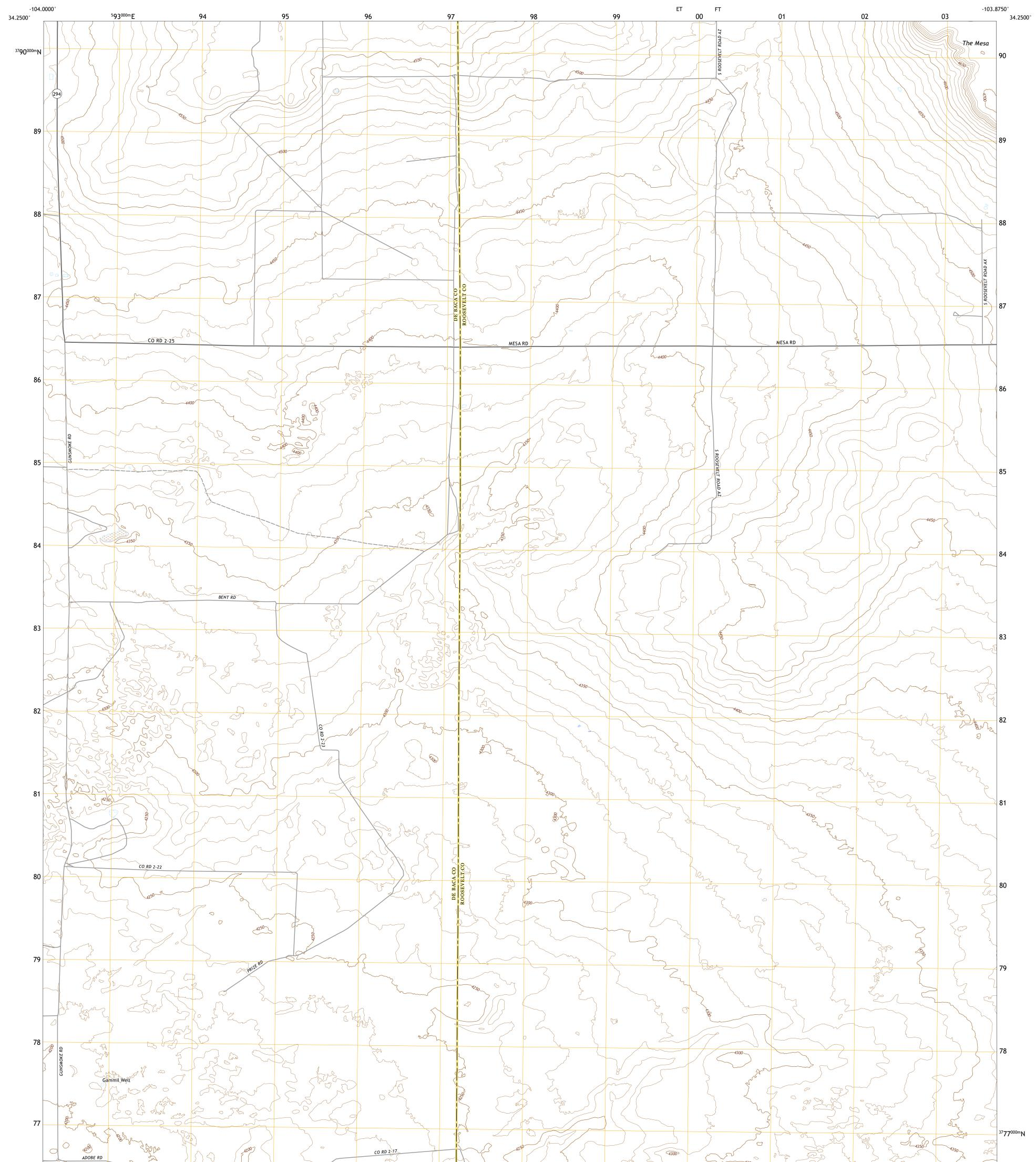


U.S. DEPARTMENT OF THE INTERIOR U.S. GEOLOGICAL SURVEY










Produced by the United States Geological Survey North American Datum of 1983 (NAD83) World Geodetic System of 1984 (WGS84). Projection and 1 000-meter grid:Universal Transverse Mercator, Zone 13S This map is not a legal document. Boundaries may be generalized for this map scale. Private lands within government reservations may not be shown. Obtain permission before entering private lands.

Imagery......NAIP, May 2016 - August 2016Roads.....U.S.Census Bureau, 2016Names......GNIS, 1980 - 2015Hydrography.....National Hydrography Dataset, 2002 - 2018Contours.....National Elevation Dataset, 2019Boundaries.....Multiple sources; see metadata file 2017 - 2018Public Land Survey System......BLM, 2019Wetlands.....FWS National Wetlands Inventory 2003 - 2005



NSN. 7 6 4 3 0 1 6 3 8 3 1 7 8 NGA REF NO. US GSX24K16739