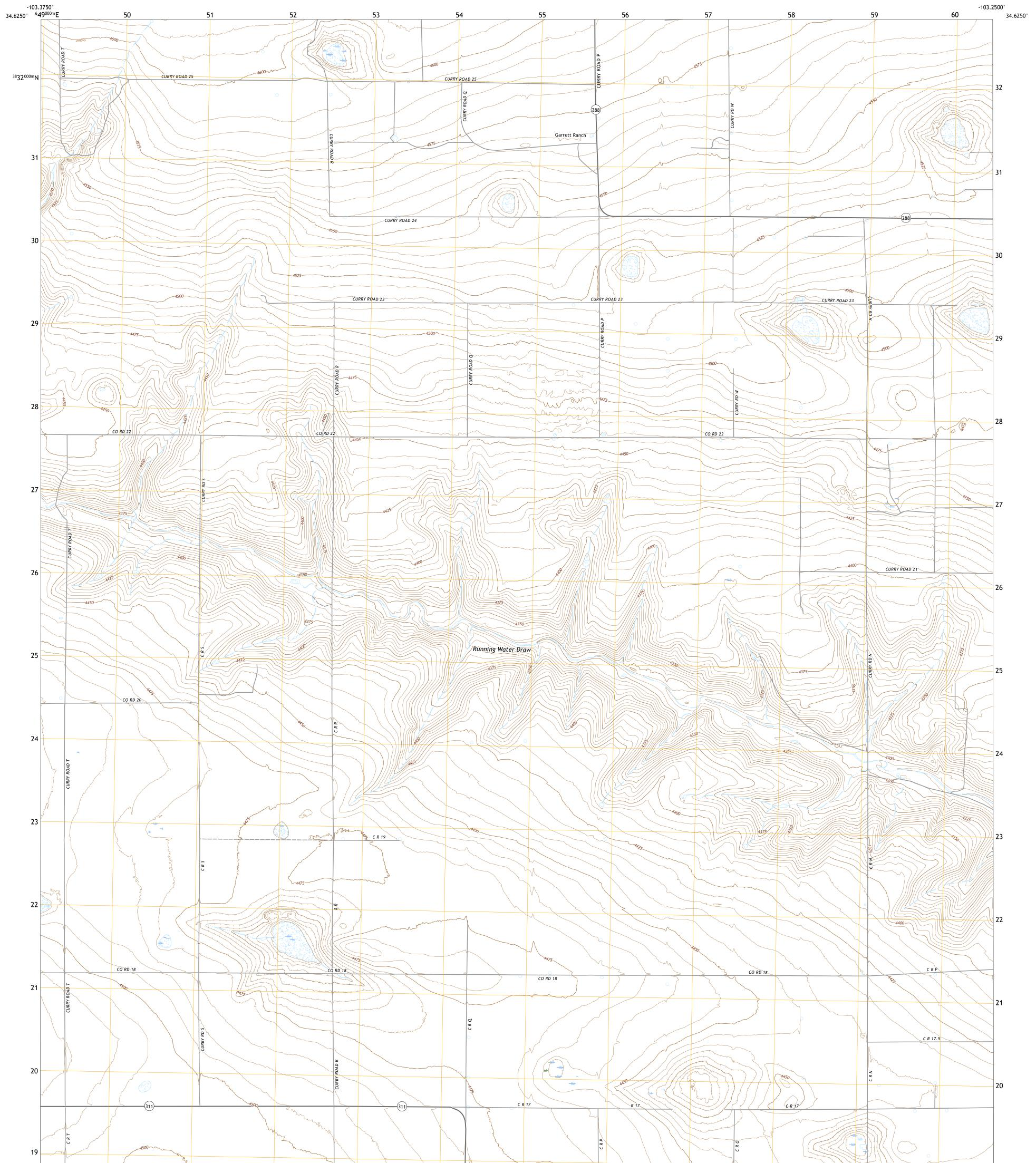



U.S. DEPARTMENT OF THE INTERIOR U.S. GEOLOGICAL SURVEY



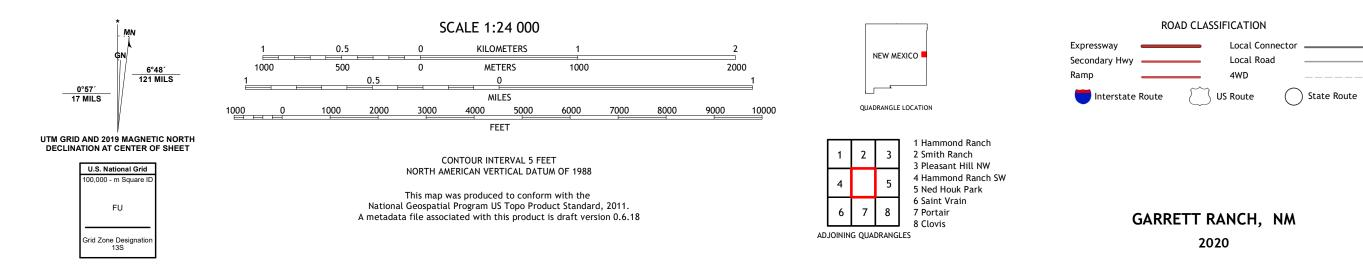
GARRETT RANCH QUADRANGLE NEW MEXICO - CURRY COUNTY 7.5-MINUTE SERIES





Produced by the United States Geological Survey North American Datum of 1983 (NAD83) World Geodetic System of 1984 (WGS84). Projection and 1 000-meter grid:Universal Transverse Mercator, Zone 13S This map is not a legal document. Boundaries may be generalized for this map scale. Private lands within government reservations may not be shown. Obtain permission before entering private lands.

Imagery......NAIP, May 2016 - August 2016 Roads......ORIS, 1979 - 2015 Hydrography......GNIS, 1979 - 2015 Contours.....National Hydrography Dataset, 1899 - 2018 Contours.....National Elevation Dataset, 2017 Boundaries.....Multiple sources; see metadata file 2017 - 2018 Public Land Survey System......BLM, 2019 Wetlands......BLM, 2005



NSN. 7 6 4 3 0 1 6 3 8 3 1 8 5 NGA REF NO. US GSX24 K 16 8 9 3