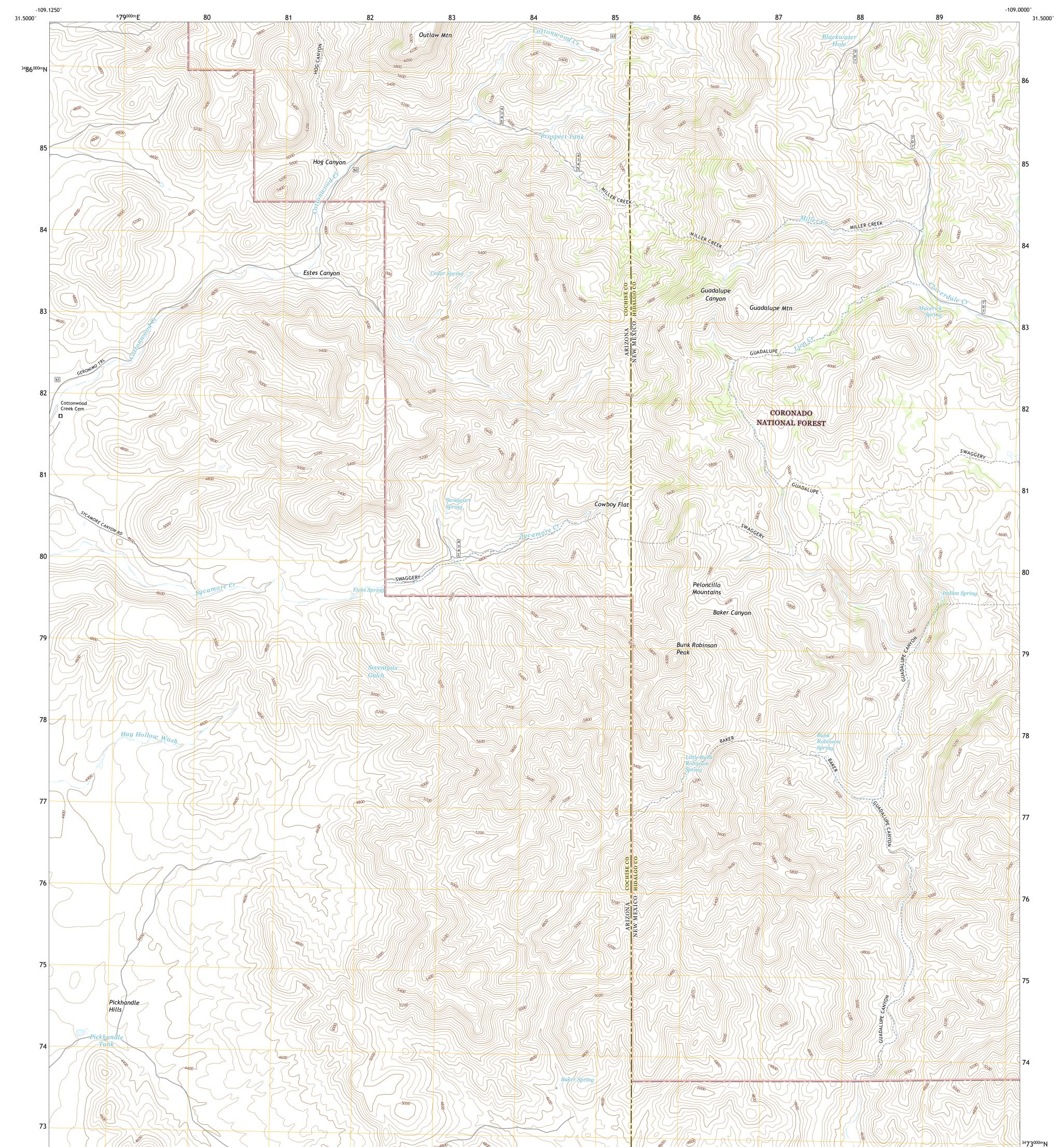


## U.S. DEPARTMENT OF THE INTERIOR U.S. GEOLOGICAL SURVEY



UTS STRIKE

GUADALUPE SPRING QUADRANGLE NEW MEXICO - ARIZONA 7.5-MINUTE SERIES





**Produced by the United States Geological Survey** North American Datum of 1983 (NAD83) World Geodetic System of 1984 (WGS84). Projection and 1 000-meter grid:Universal Transverse Mercator, Zone 12R This map is not a legal document. Boundaries may be generalized for this map scale. Private lands within government reservations may not be shown. Obtain permission before entering private lands.

.....NAIP, June 2016 - November 2017 Imagery.... Roads..... 

 Imagery
 NAIP, June 2016 - November 2017

 Roads
 U.S. Census
 Bureau,
 2018

 Roads
 within
 US
 Forest
 Service
 Lands
 FSTopo
 Data

 with limited Forest
 Service updates, 2013 - 2018
 Names.
 GNIS, 1980 - 2019

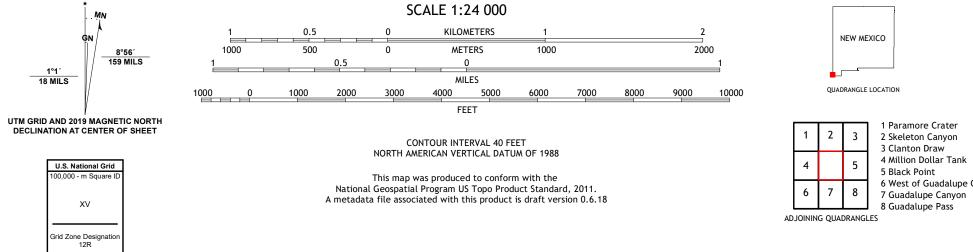
 Hydrography
 National
 Hydrography
 Dataset, 1899 - 2019

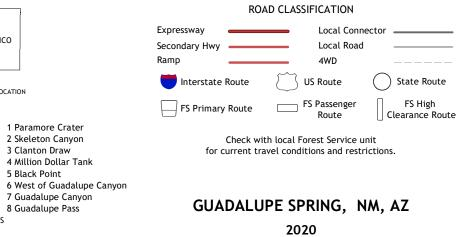
 Contours
 National
 Elevation
 Dataset, 2001 - 2012

 Boundaries
 Multiple
 sources; see
 metadata
 file
 2017 - 2018

 Public
 Land Survey
 System
 BLM, 2017 - 2019
 Wetlands
 Inventory
 Not Available

1°1´ 18 MILS





##