

Produced by the United States Geological Survey North American Datum of 1983 (NAD83) World Geodetic System of 1984 (WGS84). Projection and 1 000-meter grid: Universal Transverse Mercator, Zone 13S 10 000-foot ticks: New Mexico Coordinate System of 1983 (central zone)

This map is not a legal document. Boundaries may be generalized for this map scale. Private lands within government reservations may not be shown. Obtain permission before entering private lands.

GŅ

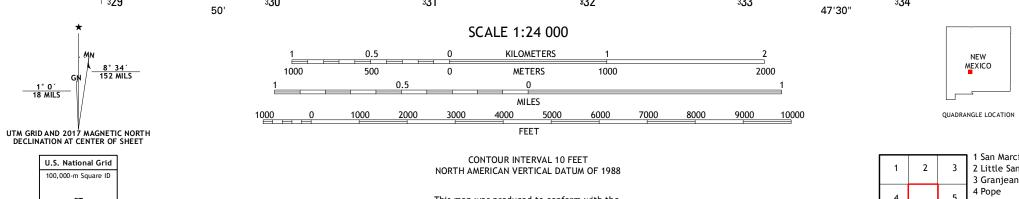
U.S. National Grid 100,000-m Square ID

ст

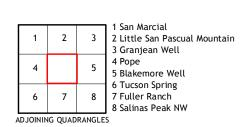
Grid Zone Designation 13S

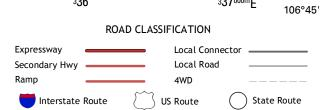
<u>1°0′</u> 18 MILS

ImageryN	AIP, October 2014
Roads U.S. Census	Bureau, 2015 - 2016
Names	GNIS, 2016
HydrographyNational Hydrogr	raphy Dataset, 2014
ContoursNational Eleva	ation Dataset, 2000
BoundariesMultiple sources; see met	adata file 1972 - 2016
Public Land Survey System	BLM, 2016
WetlandsFWS National Wetlands Inv	entory 1977 - 2014



This map was produced to conform with the National Geospatial Program US Topo Product Standard, 2011. A metadata file associated with this product is draft version 0.6.19





HARRIET RANCH, NM

2017

