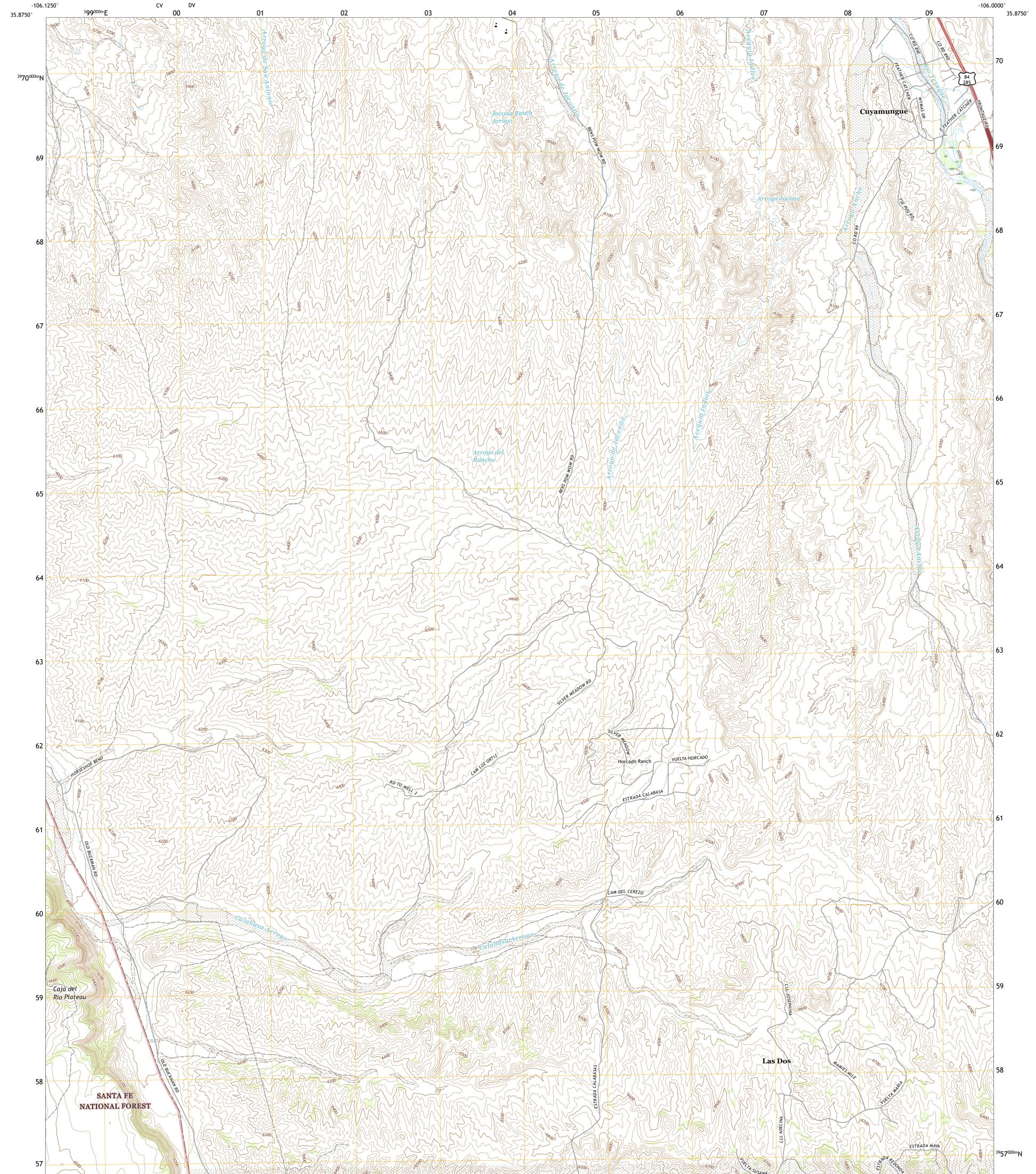


U.S. DEPARTMENT OF THE INTERIOR U.S. GEOLOGICAL SURVEY




ULST SPACE

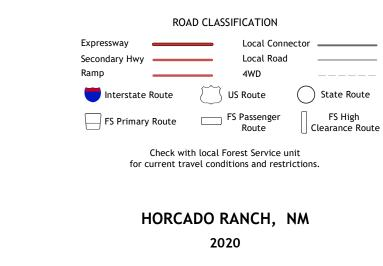
HORCADO RANCH QUADRANGLE NEW MEXICO - SANTA FE COUNTY 7.5-MINUTE SERIES





Produced by the United States Geological Survey North American Datum of 1983 (NAD83) World Geodetic System of 1984 (WGS84). Projection and 1 000-meter grid:Universal Transverse Mercator, Zone 13S This map is not a legal document. Boundaries may be generalized for this map scale. Private lands within government reservations may not be shown. Obtain permission before entering private lands.





1 Puye 2 Espanola

3 Cundiyo 4 White Rock

6 Montoso Peak

5 Tesuque

7 Agua Fria

8 Santa Fe

NSN. 7 6 4 3 0 1 6 3 8 3 3 2 6 NGA REF NO. US GSX24 K 2 1 0 1 2