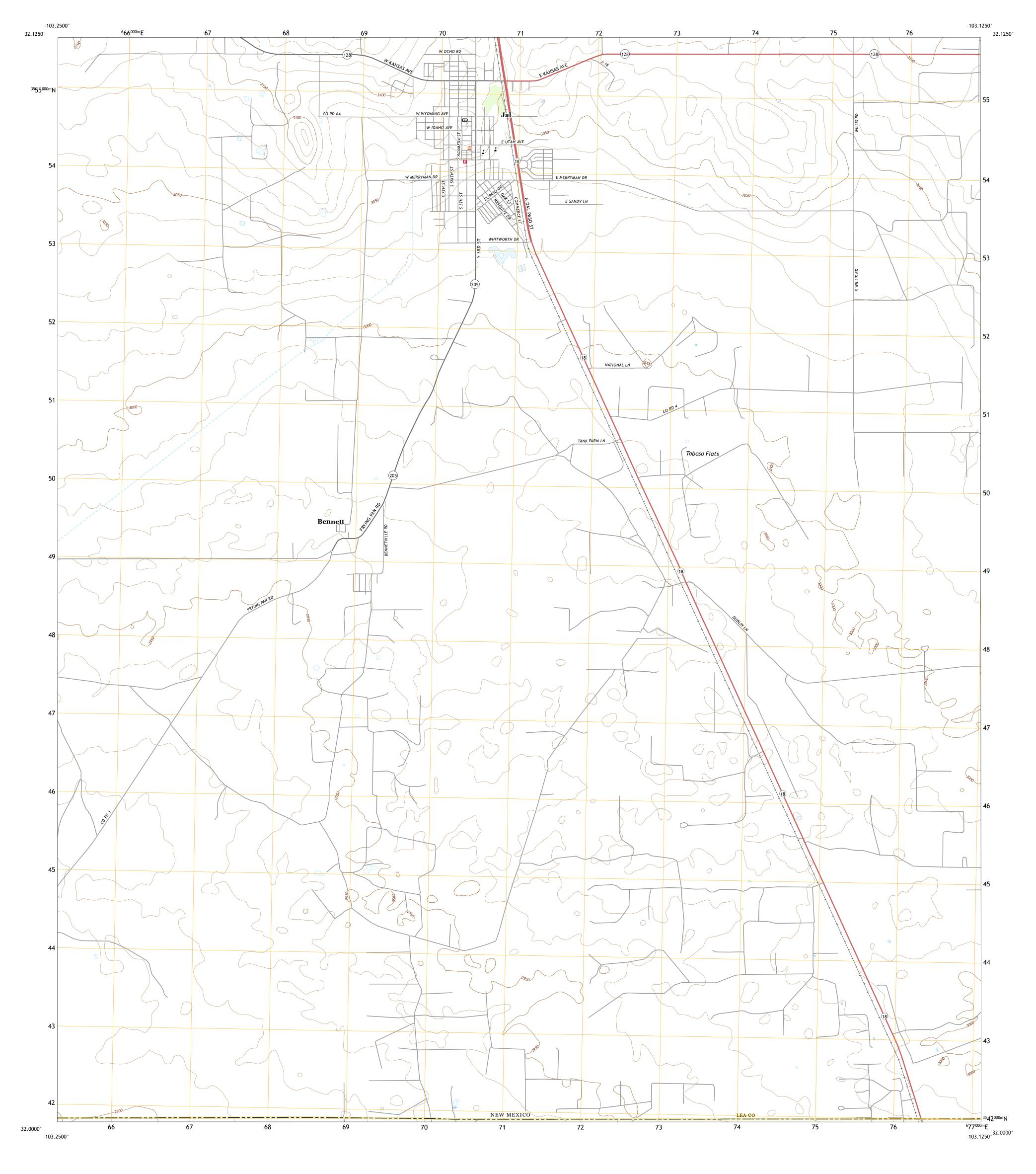


JAL QUADRANGLE
NEW MEXICO - TEXAS
7.5-MINUTE SERIES





Produced by the United States Geological Survey

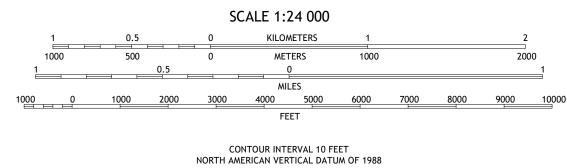
North American Datum of 1983 (NAD83) World Geodetic System of 1984 (WGS84). Projection and 1 000-meter grid:Universal Transverse Mercator, Zone 13S\13R



FR

Grid Zone Designati

13S 13S 32°N



This map was produced to conform with the National Geospatial Program US Topo Product Standard, 2011. A metadata file associated with this product is draft version 0.6.18



NEW MEXICO

ROAD CLASSIFICATION

US Route

Secondary Hwy -

Interstate Route

Local Connector ———

State Route

Local Road

4WD