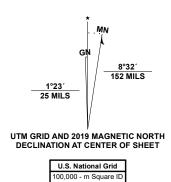


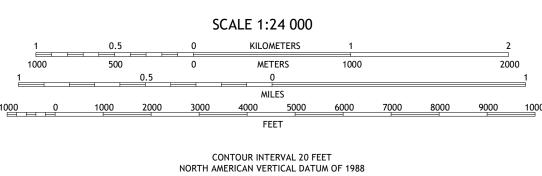
Produced by the United States Geological Survey

32.6250°

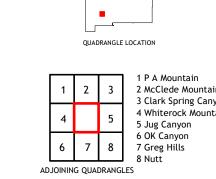
32.7500°



Grid Zone Designation



This map was produced to conform with the National Geospatial Program US Topo Product Standard, 2011. A metadata file associated with this product is draft version 0.6.18





NEW MEXICO

ROAD CLASSIFICATION

US Route

4WD

Secondary Hwy -

Interstate Route