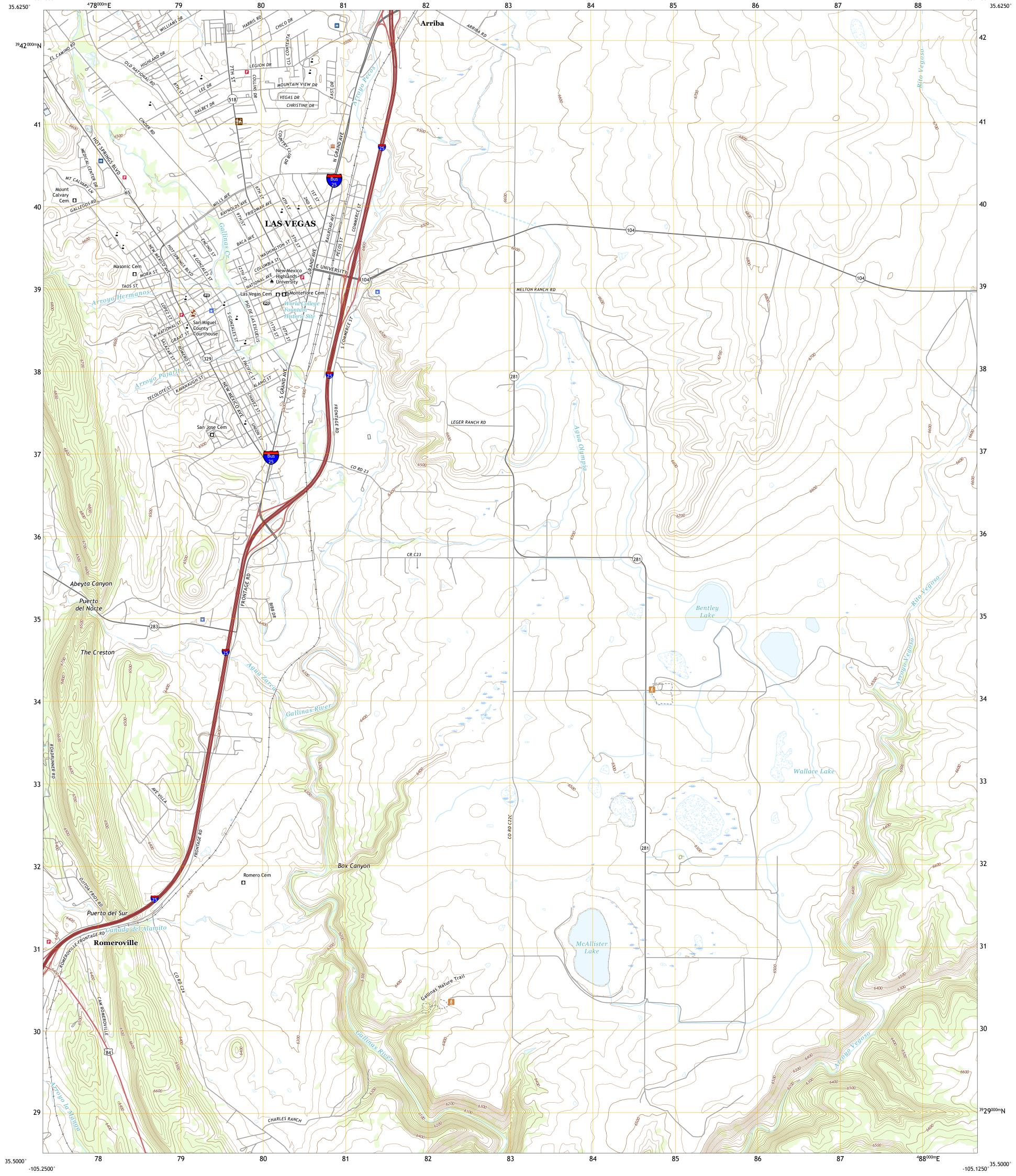
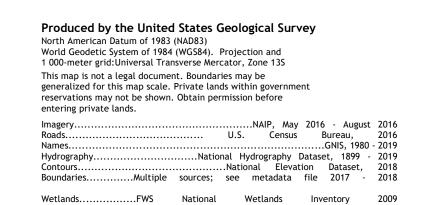
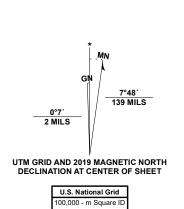
U.S. DEPARTMENT OF THE INTERIOR The National Map
US Topo U.S. GEOLOGICAL SURVEY 7.5-MINUTE SERIES -105.2500° -105.1250° 35.6250° Arriba $^{39}42^{000m}N$

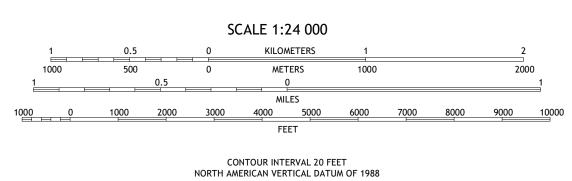






DV

Grid Zone Designati 13S



This map was produced to conform with the National Geospatial Program US Topo Product Standard, 2011. A metadata file associated with this product is draft version 0.6.18



ADJOINING QUADRANGLES

7 Los Montoyas

8 La Liendre

