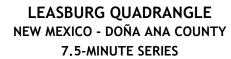
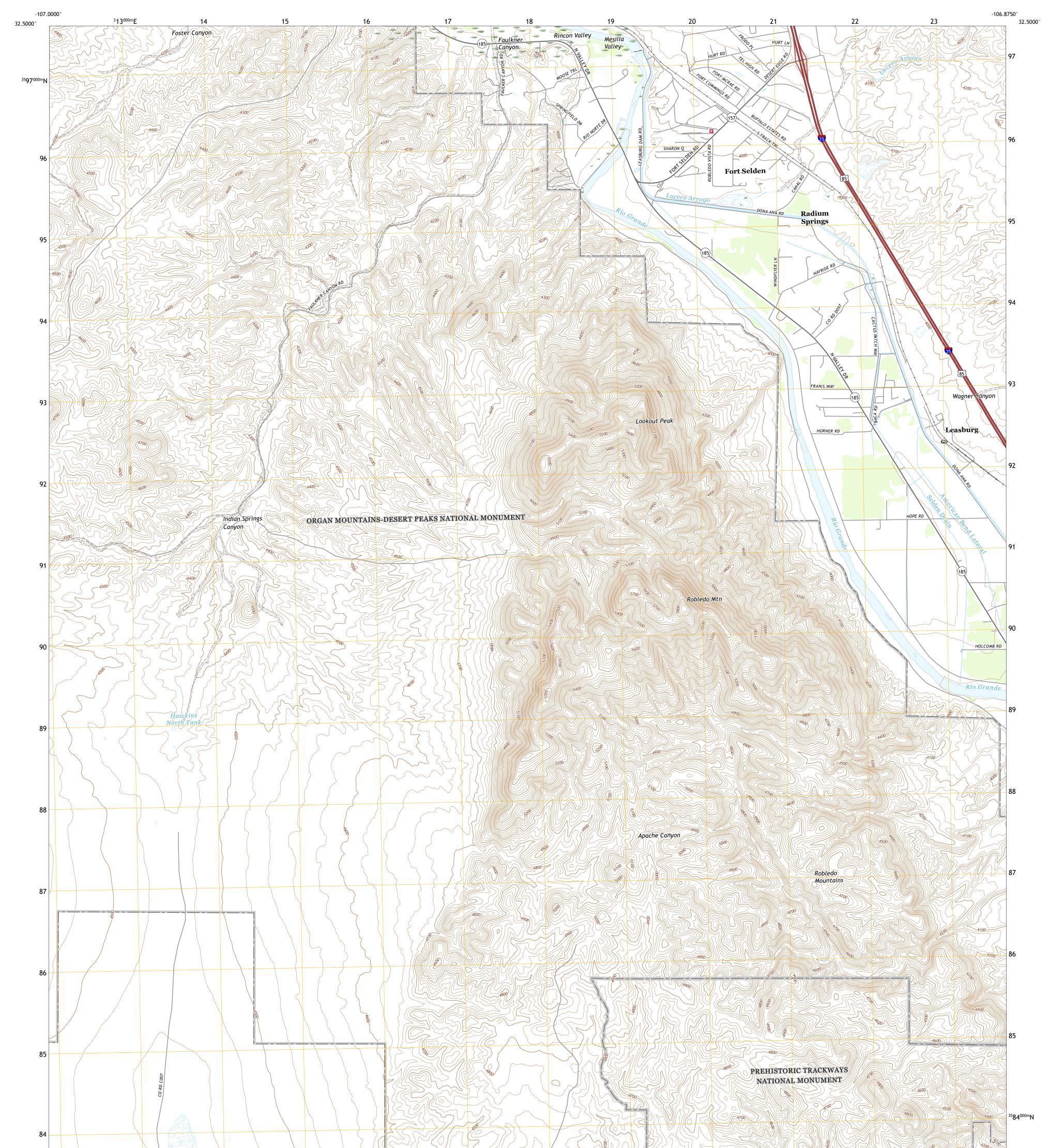


U.S. DEPARTMENT OF THE INTERIOR U.S. GEOLOGICAL SURVEY










Produced by the United States Geological Survey North American Datum of 1983 (NAD83) World Geodetic System of 1984 (WGS84). Projection and 1 000-meter grid:Universal Transverse Mercator, Zone 13S This map is not a legal document. Boundaries may be generalized for this map scale. Private lands within government reservations may not be shown. Obtain permission before entering private lands.

Imagery......NAIP, June 2016 - August 2016Roads.....U.S.Census Bureau, 2016Names.....GNIS, 1980 - 2019Hydrography.....National Hydrography Dataset, 2005 - 2018Contours.....National Hydrography Dataset, 2001Boundaries.....Multiple sources; see metadata file 2017 - 2018Public Land Survey System......BLM, 2019Wetlands.....FWS National Wetlands Inventory 1984



NSN. 7 6 4 3 0 1 6 3 8 3 4 9 5 NGA REF NO. US GSX 2 4 K 2 5 2 4 6