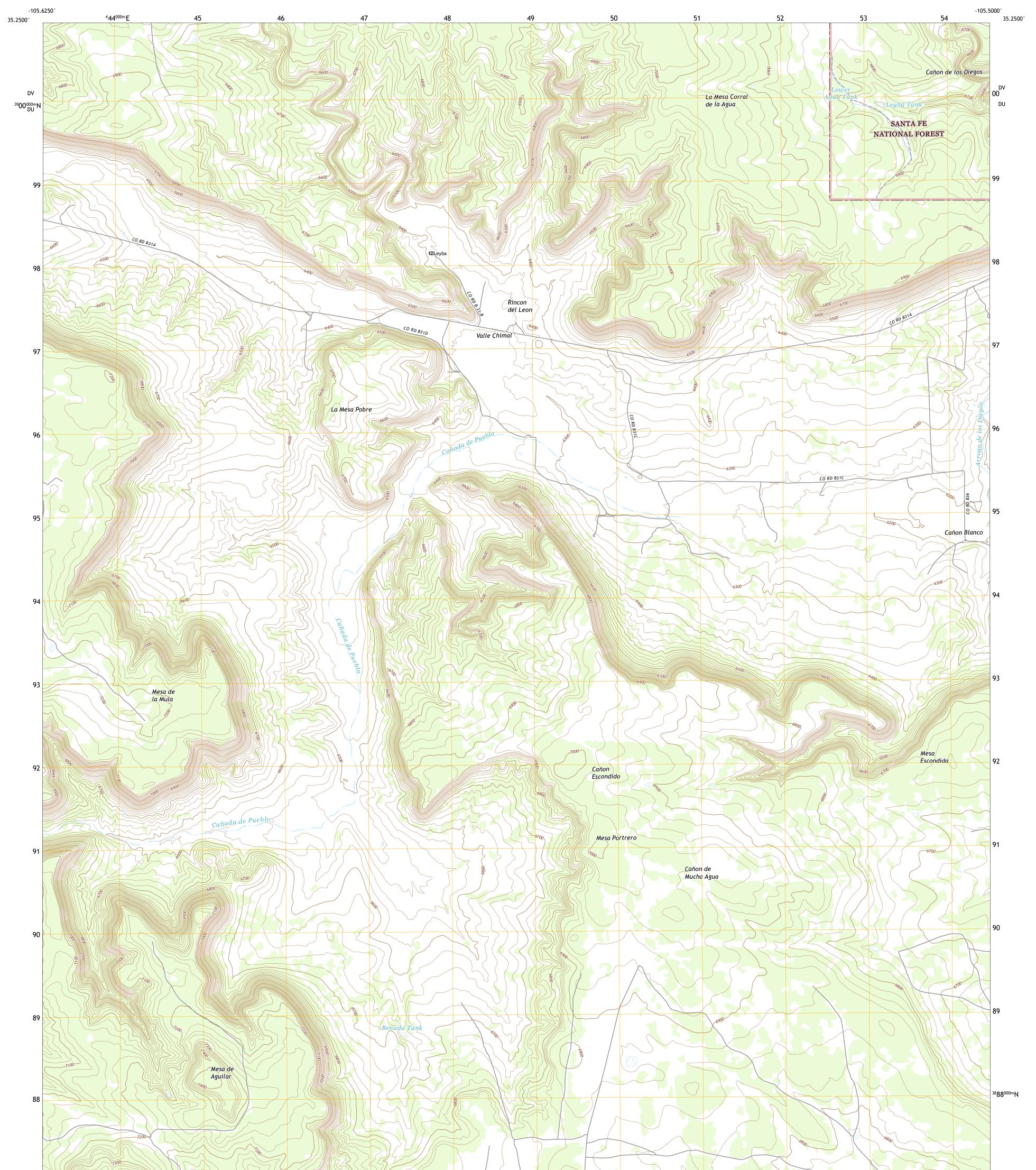


## U.S. DEPARTMENT OF THE INTERIOR U.S. GEOLOGICAL SURVEY



UTS STREET


LEYBA QUADRANGLE NEW MEXICO - SAN MIGUEL COUNTY 7.5-MINUTE SERIES

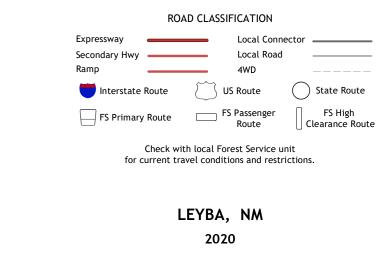




**Produced by the United States Geological Survey** North American Datum of 1983 (NAD83) World Geodetic System of 1984 (WGS84). Projection and 1 000-meter grid:Universal Transverse Mercator, Zone 13S This map is not a legal document. Boundaries may be generalized for this map scale. Private lands within government reservations may not be shown. Obtain permission before entering private lands.

Imagery......NAIP, May 2016 - August 2016 Roads......U.S. Census Bureau, 2016 Roads within US Forest Service Lands.......FSTopo Data with limited Forest Service updates, 2013 Names......GNIS, 1980 - 1993 Hydrography......Sational Hydrography Dataset, 1899 - 2019 Contours.....National Elevation Dataset, 2018 Boundaries.....Multiple sources; see metadata file 2017 - 2018 Public Land Survey System......BLM, 2019 Wetlands......BLM, 2019





1 Rencona

5 Aurora

7 El Cabo

5

8

2 Laguna Ortiz

3 Sena 4 Mesa El Toro

6 Clines Corners

8 Jacinto Mesa

## NSN. 7 6 4 3 0 1 6 3 8 3 5 0 4 NGA REF NO. US GSX24 K 2 5 6 0 6