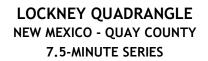
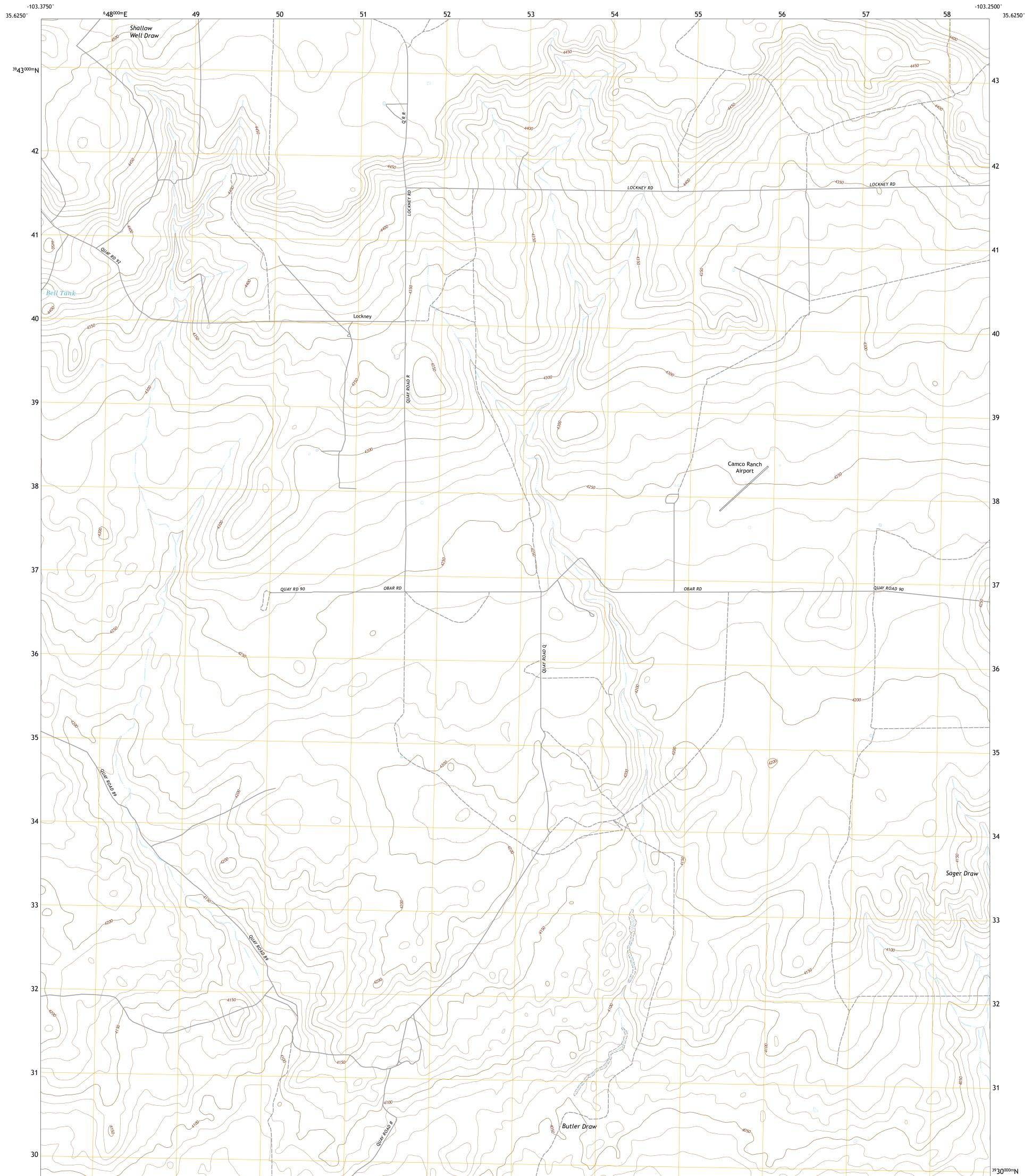


U.S. DEPARTMENT OF THE INTERIOR U.S. GEOLOGICAL SURVEY









Produced by the United States Geological Survey North American Datum of 1983 (NAD83) World Geodetic System of 1984 (WGS84). Projection and 1 000-meter grid:Universal Transverse Mercator, Zone 13S This map is not a legal document. Boundaries may be generalized for this map scale. Private lands within government reservations may not be shown. Obtain permission before entering private lands.

 Imagery......NAIP, May 2016 - August 2016

 Roads......NAIP, May 2016 - August 2016

 Roads......Naional U.S. Census Bureau, 2016

 Names......GNIS, 1980 - 1992


 Hydrography......Rational Hydrography Dataset, 2003 - 2018

 Contours......National Elevation Dataset, 1999 - 2001

 Boundaries......Multiple sources; see metadata file 2017 - 2018

 Public Land Survey System.......BLM, 2019

 Wetlands......FWS National Wetlands Inventory Not Available



NSN. 7 6 4 3 0 1 6 3 8 3 5 3 1 NGA REF NO. US GSX24 K 2 6 1 9 3