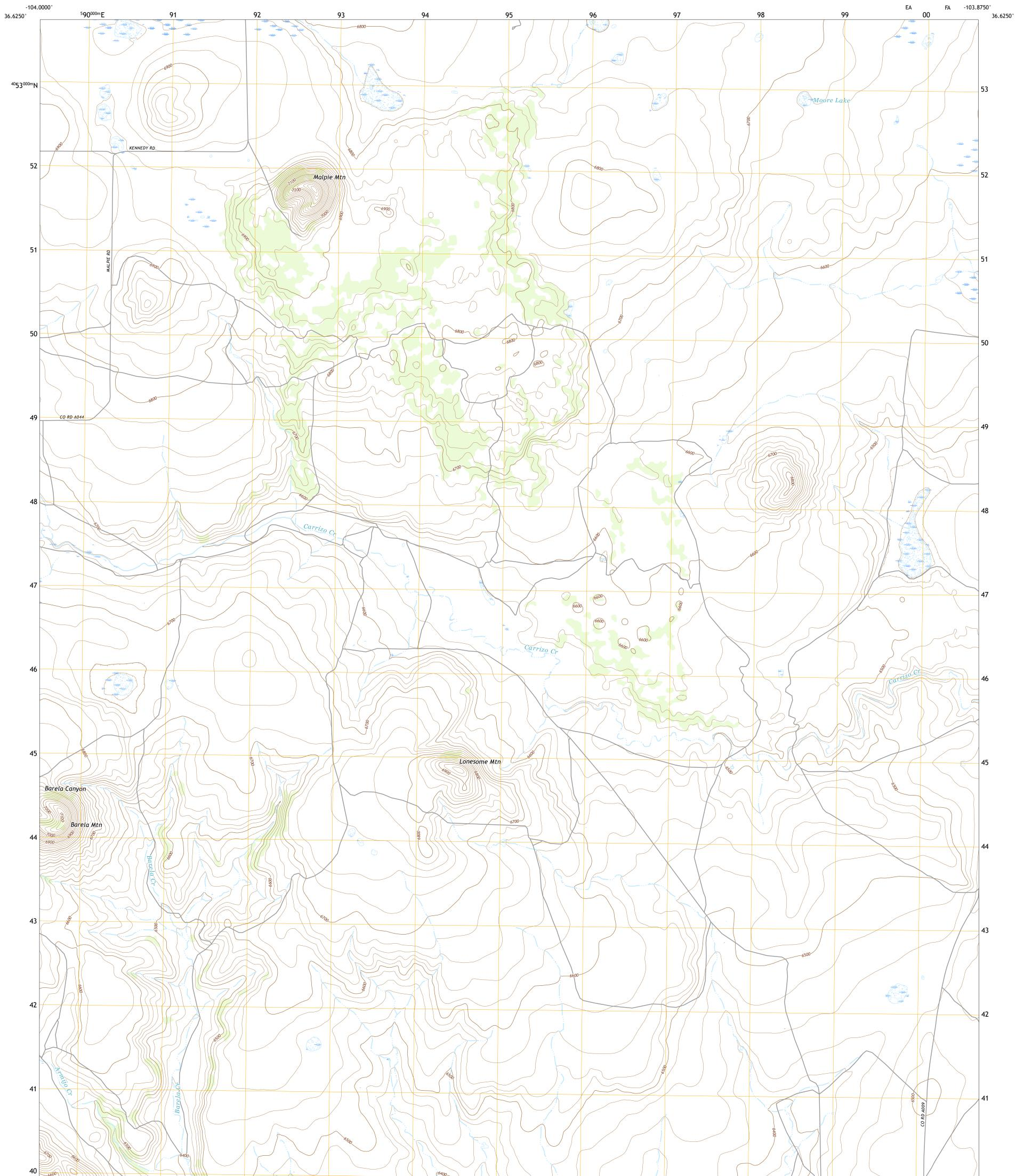



## U.S. DEPARTMENT OF THE INTERIOR U.S. GEOLOGICAL SURVEY



MALPIE MOUNTAIN QUADRANGLE NEW MEXICO - UNION COUNTY 7.5-MINUTE SERIES





Produced by the United States Geological Survey North American Datum of 1983 (NAD83) World Geodetic System of 1984 (WGS84). Projection and 1 000-meter grid:Universal Transverse Mercator, Zone 13S This map is not a legal document. Boundaries may be generalized for this map scale. Private lands within government reservations may not be shown. Obtain permission before entering private lands.

 Imagery......NAIP, May 2016 - August 2016

 Roads......U.S.
 Census

 Bureau,
 2016

 Names.....GNIS,
 1980

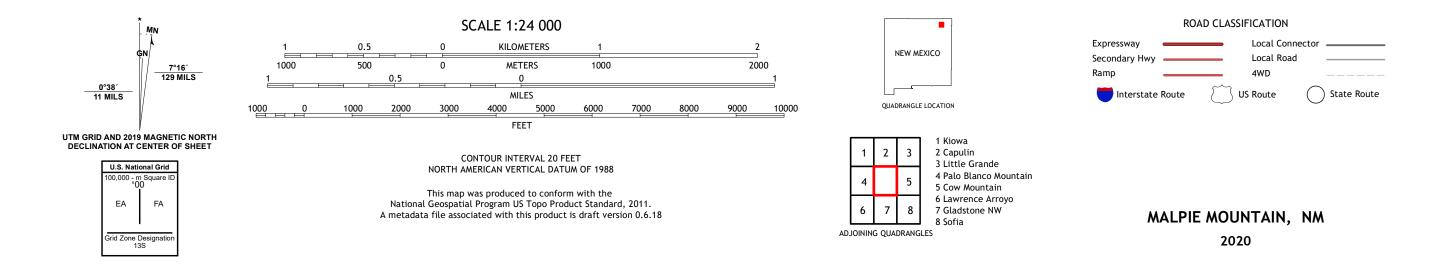
 Hydrography
 Dataset,
 2003 - 2019

 Contours.....National Hydrography Dataset,
 2003 - 2019

 Boundaries......Multiple sources; see metadata file
 2017 - 2018

 Public Land Survey System.......BLM,
 2019

 Wetlands......FWS
 National
 Wetlands



## NSN. 7643016383589 NGA REF NO. US GS X 24 K 2 7363