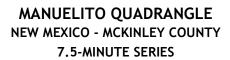
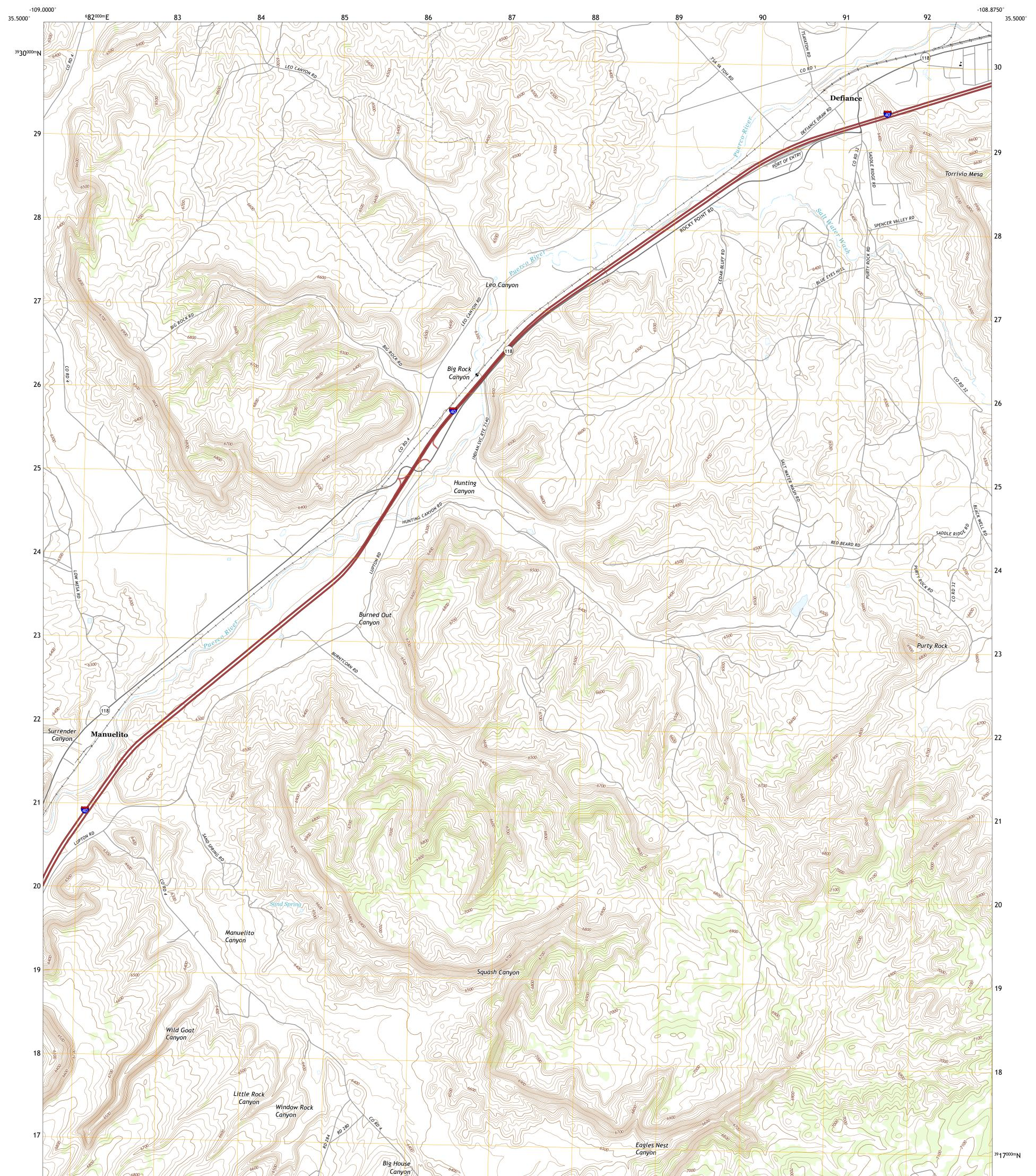


U.S. DEPARTMENT OF THE INTERIOR U.S. GEOLOGICAL SURVEY









Produced by the United States Geological Survey North American Datum of 1983 (NAD83) World Geodetic System of 1984 (WGS84). Projection and 1 000-meter grid:Universal Transverse Mercator, Zone 12S This map is not a legal document. Boundaries may be generalized for this map scale. Private lands within government reservations may not be shown. Obtain permission before entering private lands.

 Imagery......NAIP, May 2016 - August 2016

 Roads.....U.S.
 Census
 Bureau, 2016

 Names......GNIS, 1980 - 2011

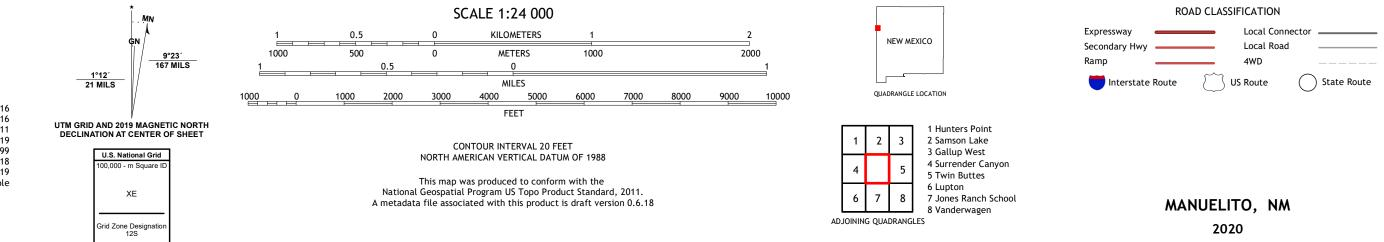
 Hydrography.....National Hydrography Dataset, 2002 - 2019

 Contours.....National Elevation Dataset, 1999

 Boundaries.....Multiple sources; see metadata file 2017 - 2018

 Public Land Survey System......BLM, 2019

 Wetlands.....FWS National Wetlands Inventory Not Available



NSN. 7 6 4 3 0 1 6 3 8 3 6 0 0 NGA REF NO. US GS X 2 4 K 2 7 5 6 0