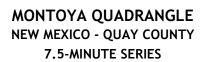
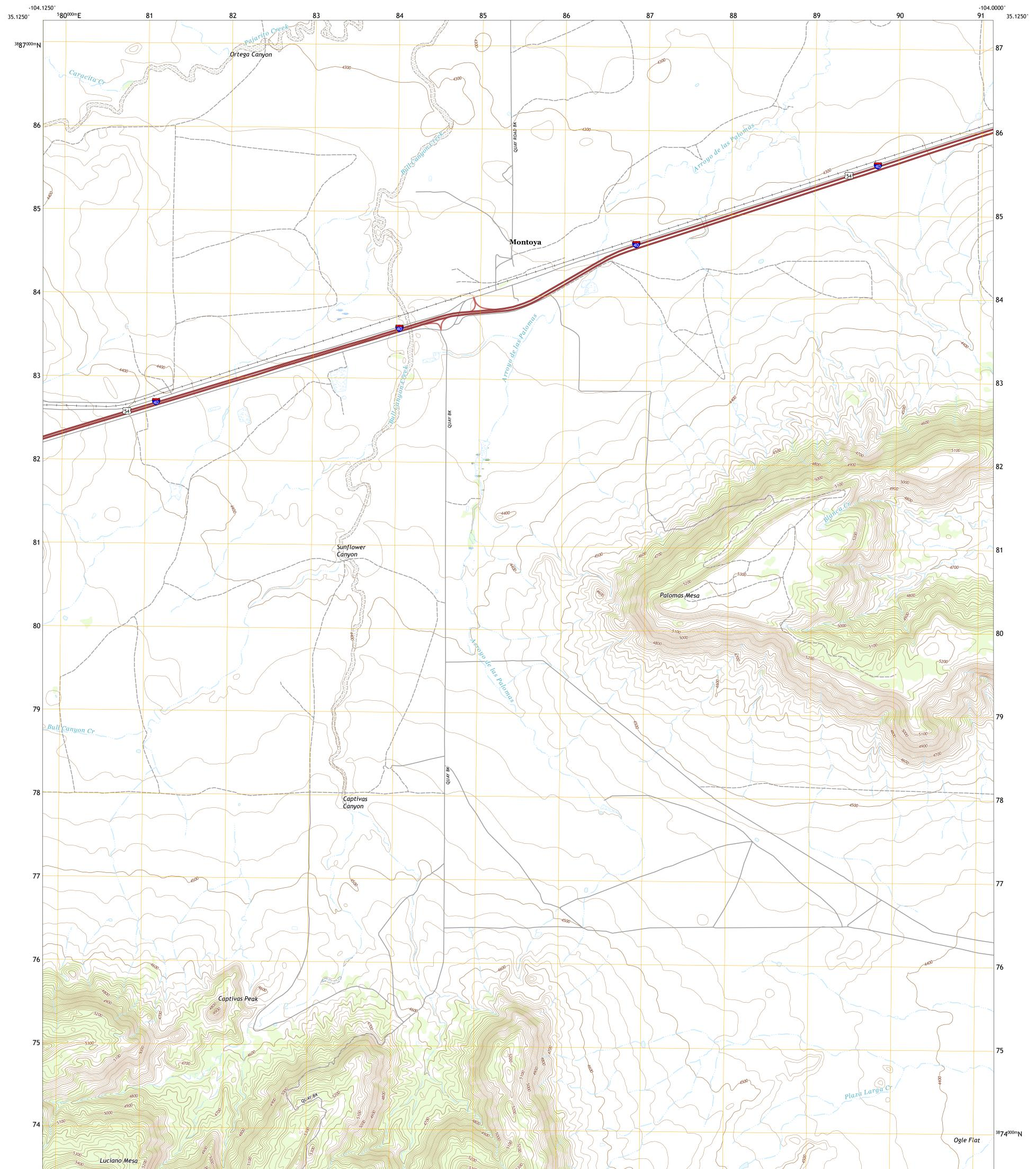


## U.S. DEPARTMENT OF THE INTERIOR U.S. GEOLOGICAL SURVEY



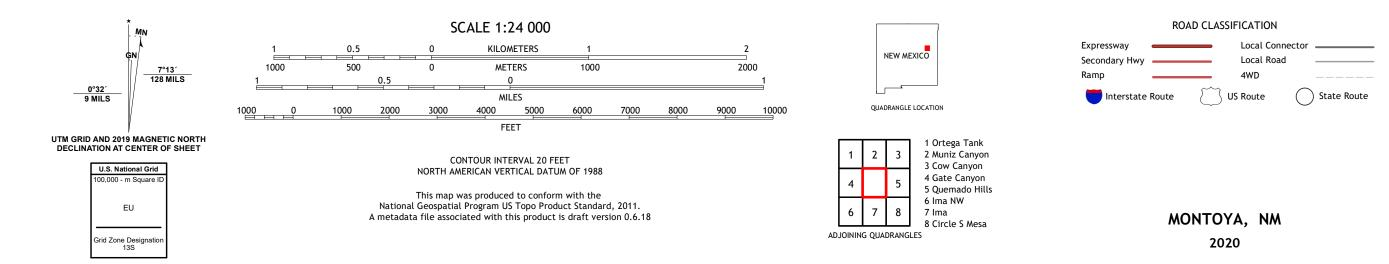






Produced by the United States Geological Survey North American Datum of 1983 (NAD83) World Geodetic System of 1984 (WGS84). Projection and 1 000-meter grid:Universal Transverse Mercator, Zone 13S This map is not a legal document. Boundaries may be generalized for this map scale. Private lands within government reservations may not be shown. Obtain permission before entering private lands.

Imagery......NAIP, May 2016 - August 2016Roads......U.S.CensusBureau,2016Names......GNIS,1980Hydrography.....National Hydrography Dataset,1899 - 2018Contours.....National Elevation Dataset,1998Boundaries.....Multiple sources;see metadataFibelic Land Survey System......BLM,2019Wetlands.....FWSNational WetlandsInventory2003 - 2005



## NSN. 7 6 4 3 0 1 6 3 8 3 6 9 3 NGA REF NO. USGSX24 K 2 9 9 6