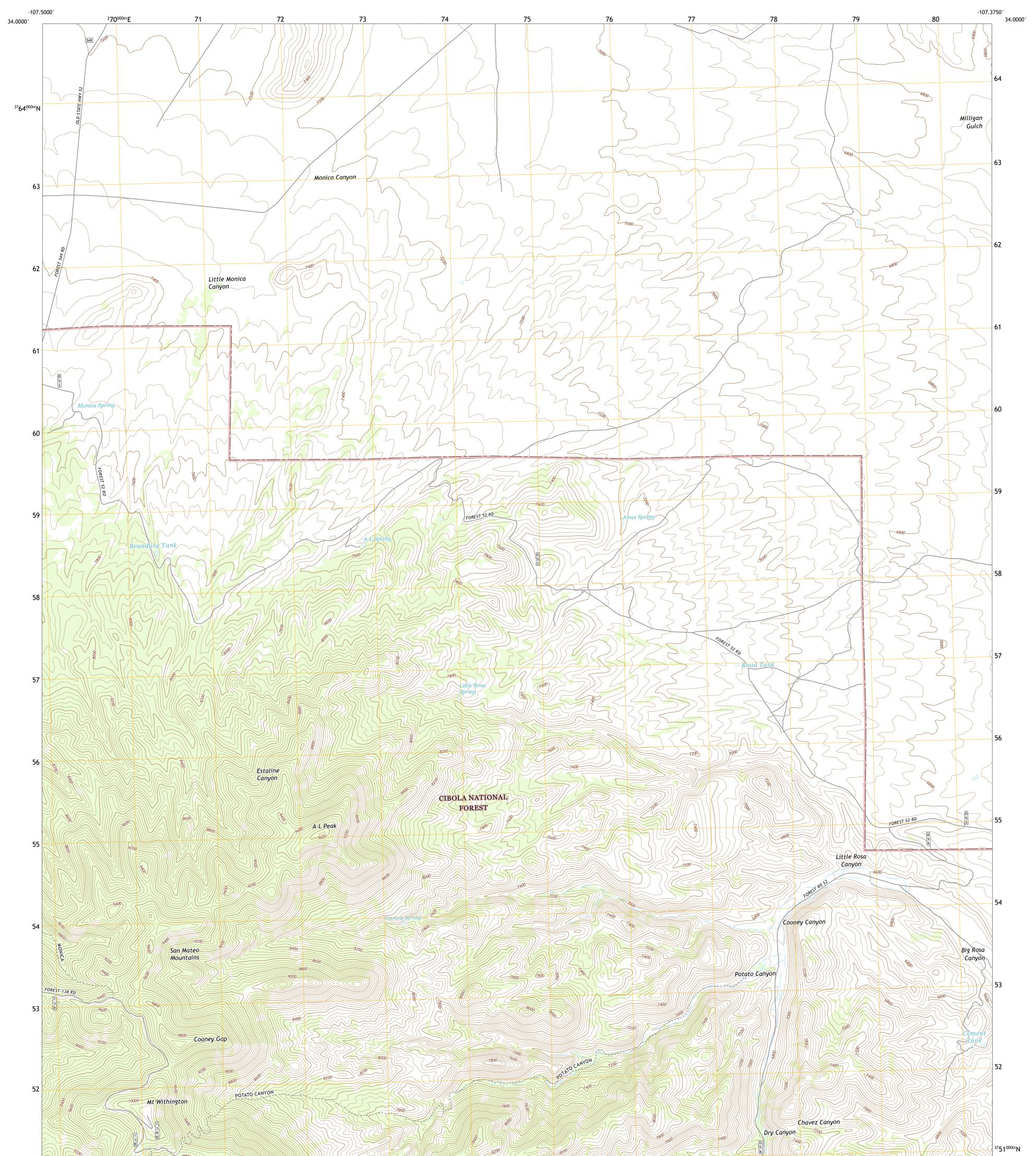


U.S. DEPARTMENT OF THE INTERIOR U.S. GEOLOGICAL SURVEY






MOUNT WITHINGTON QUADRANGLE NEW MEXICO - SOCORRO COUNTY 7.5-MINUTE SERIES

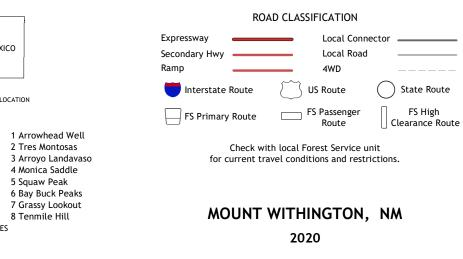




Produced by the United States Geological Survey North American Datum of 1983 (NAD83) World Geodetic System of 1984 (WGS84). Projection and 1 000-meter grid:Universal Transverse Mercator, Zone 13S This map is not a legal document. Boundaries may be generalized for this map scale. Private lands within government reservations may not be shown. Obtain permission before entering private lands.

Imagery......NAIP, June 2016 - August 2016 Roads.....U.S. Census Bureau, 2016 Roads within US Forest Service Lands......FSTopo Data with limited Forest Service updates, 2013 - 2016 Names.......GNIS, 1980 - 2011 Names......GNIS, 1980 - 2011 Hydrography......GNIS, 1980 - 2019 Contours......National Hydrography Dataset, 2005 - 2019 Boundaries.....Multiple sources; see metadata file 2019 Public Land Survey System.....BLM, 2019 Wetlands......BLM, 2019





5 Squaw Peak

NSN. 7 6 4 3 0 1 6 3 8 3 7 2 4 NGA REF NO. US GSX24 K 3 0 9 6