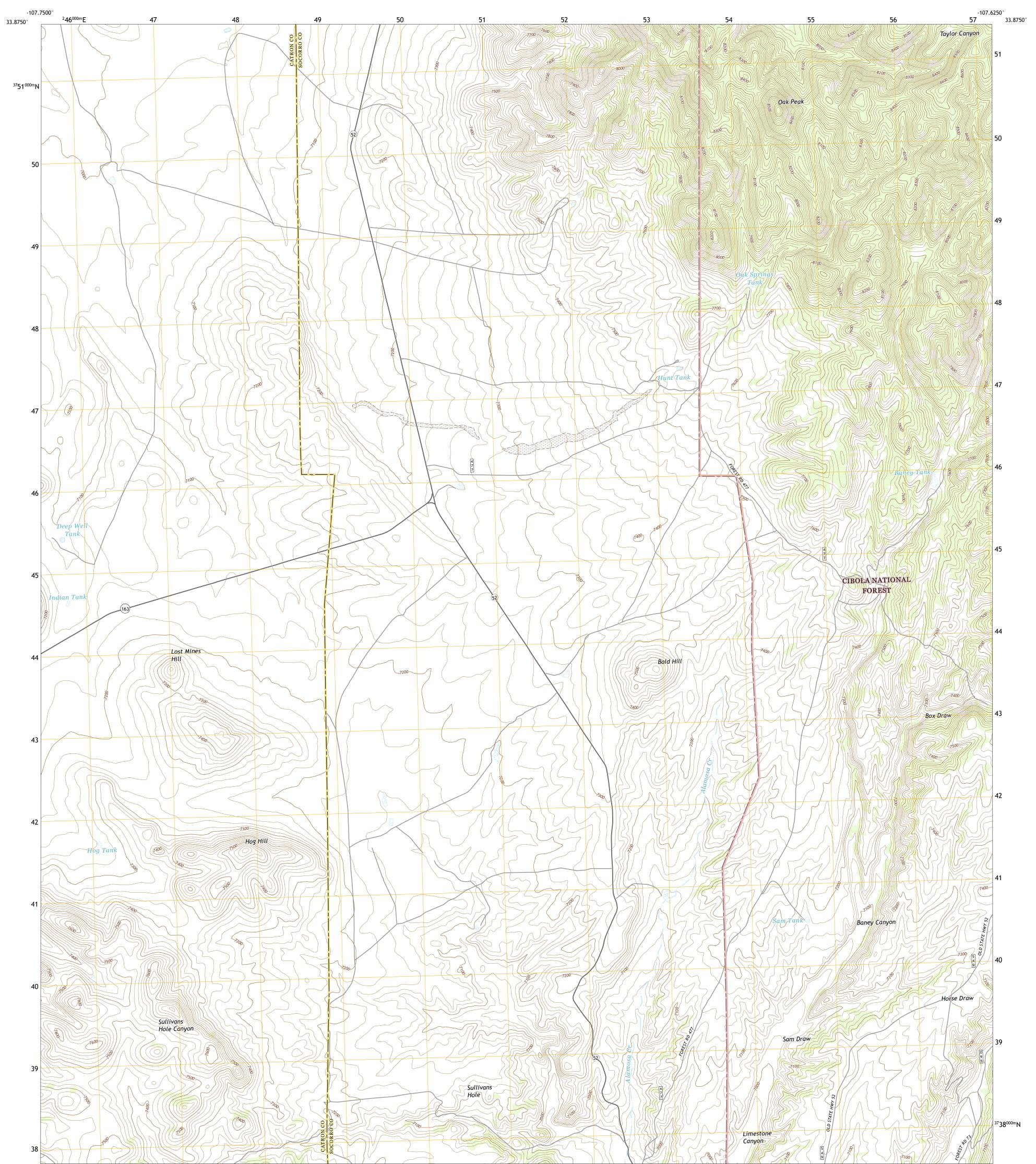



U.S. DEPARTMENT OF THE INTERIOR U.S. GEOLOGICAL SURVEY



DUEST SERVICE

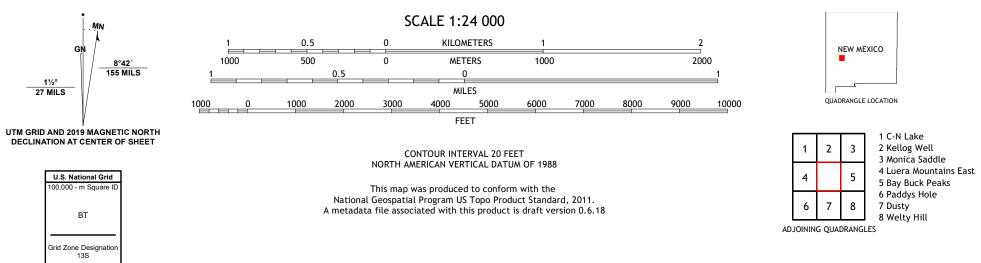
OAK PEAK QUADRANGLE NEW MEXICO 7.5-MINUTE SERIES





Produced by the United States Geological Survey North American Datum of 1983 (NAD83) World Geodetic System of 1984 (WGS84). Projection and 1 000-meter grid:Universal Transverse Mercator, Zone 13S This map is not a legal document. Boundaries may be generalized for this map scale. Private lands within government reservations may not be shown. Obtain permission before entering private lands.

Imagery		NAIP, June 2016 - August 2016		
Roads	U.S.	Census	Bureau,	2016
Roads within US Forest	Service Lands		FSTopo	Data
	with limited Forest	Service upd	ates, 2013	- 2016
Names			GNIS,	1980
Hydrography	National Hyd	Irography Dat	aset, 2005	- 2019
Contours	Natior	nal Elevatio	n Dataset,	2000
BoundariesMultiple	e sources; see m	etadata file	e 2017 -	2018
Public Land Survey Syster	n		BLM,	2019
WetlandsFWS	National Wetlands	Inventory	Not Av	ailable





NSN. 76430163837755 NGA REF NO. US GSX24 K 32755