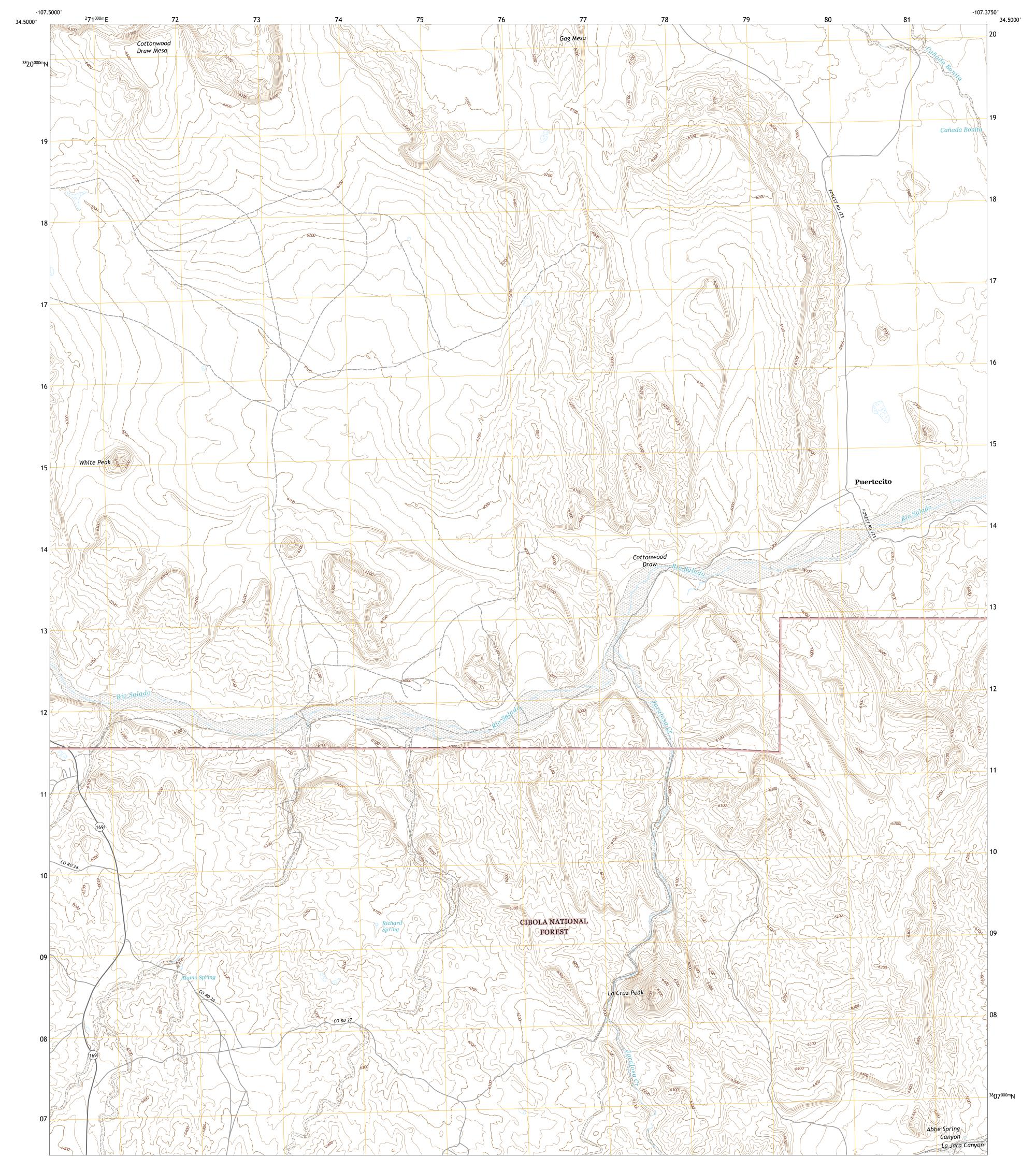


U.S. DEPARTMENT OF THE INTERIOR U.S. GEOLOGICAL SURVEY



PORTEST SUPPORT


PUERTECITO QUADRANGLE NEW MEXICO - SOCORRO COUNTY 7.5-MINUTE SERIES

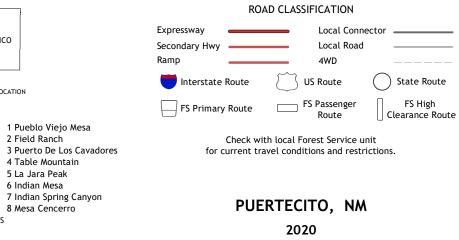




Produced by the United States Geological Survey North American Datum of 1983 (NAD83) World Geodetic System of 1984 (WGS84). Projection and 1 000-meter grid:Universal Transverse Mercator, Zone 13S This map is not a legal document. Boundaries may be generalized for this map scale. Private lands within government reservations may not be shown. Obtain permission before entering private lands.

Imagery......NAIP, June 2016 - August 2016 Roads......U.S. Census Bureau, 2016 Roads within US Forest Service Lands......FSTopo Data with limited Forest Service updates, 2013 - 2016 Names......GNIS, 1980 - 2018 Hydrography.....National Hydrography Dataset, 2002 - 2019 Contours.....National Elevation Dataset, 2019 Boundaries.....Multiple sources; see metadata file 2017 - 2018 Public Land Survey System.....BLM, 2019 Wetlands.....BLM, 2019





NSN. 764301638234K36595 NGA REF NO. USGSX24K36595