
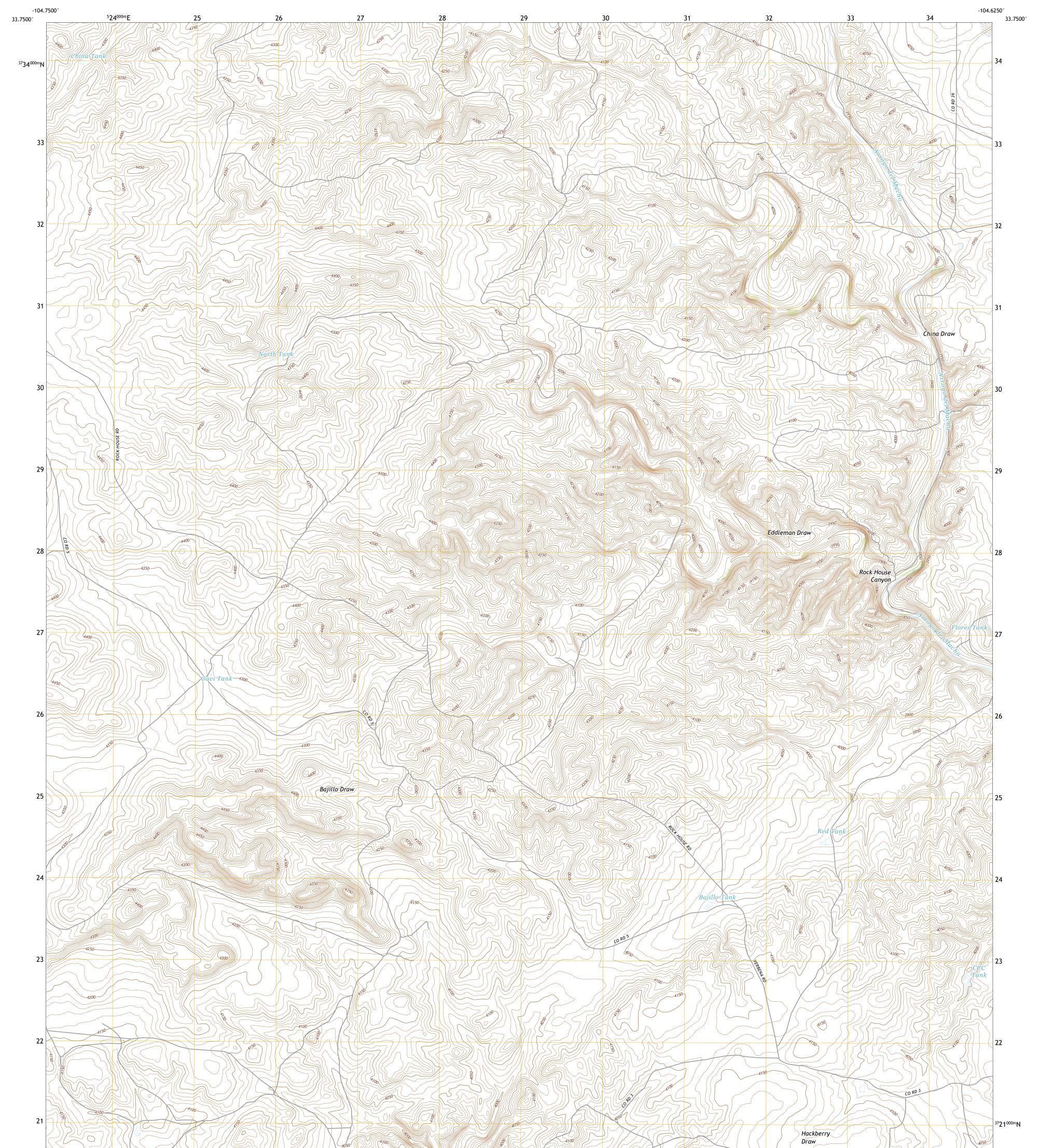


## U.S. DEPARTMENT OF THE INTERIOR U.S. GEOLOGICAL SURVEY



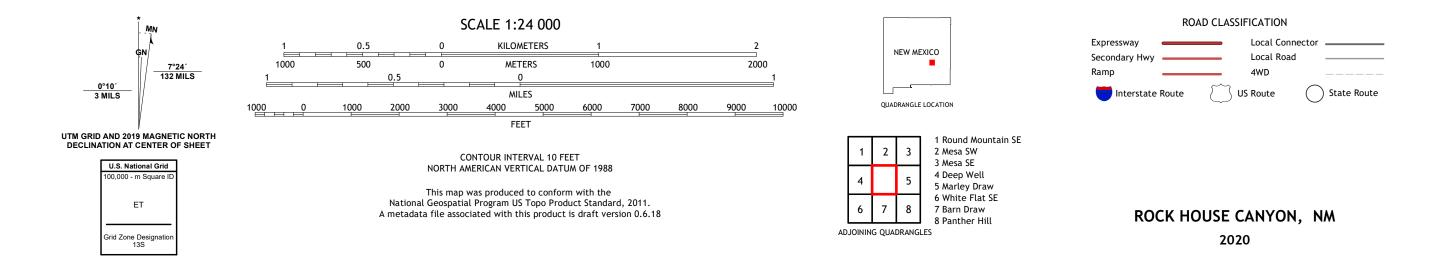






**Produced by the United States Geological Survey** North American Datum of 1983 (NAD83) World Geodetic System of 1984 (WGS84). Projection and 1 000-meter grid:Universal Transverse Mercator, Zone 13S This map is not a legal document. Boundaries may be generalized for this map scale. Private lands within government reservations may not be shown. Obtain permission before entering private lands.

Imagery......NAIP, May 2016 - August 2016Roads......U.S.CensusBureau,2016Names......GNIS,1980Hydrography.....National Hydrography Dataset, 2002 - 2018Contours.....National Elevation Dataset,1999Boundaries.....Multiple sources; see metadata file 2017 - 2018Public Land Survey System......BLM,2019Wetlands.....FWSNational WetlandsInventory1983



## NSN. 764301638243 NGA REF NO. USGSX24K38243