


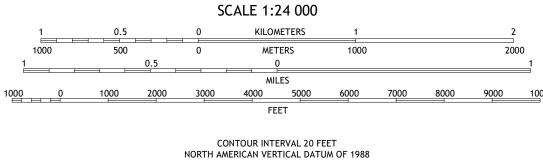


Produced by the United States Geological Survey

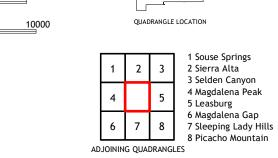


CR

Grid Zone Designati 13S



This map was produced to conform with the National Geospatial Program US Topo Product Standard, 2011. A metadata file associated with this product is draft version 0.6.18



NEW MEXICO

Secondary Hwy -

Interstate Route

ROAD CLASSIFICATION

US Route

Local Road

State Route

4WD