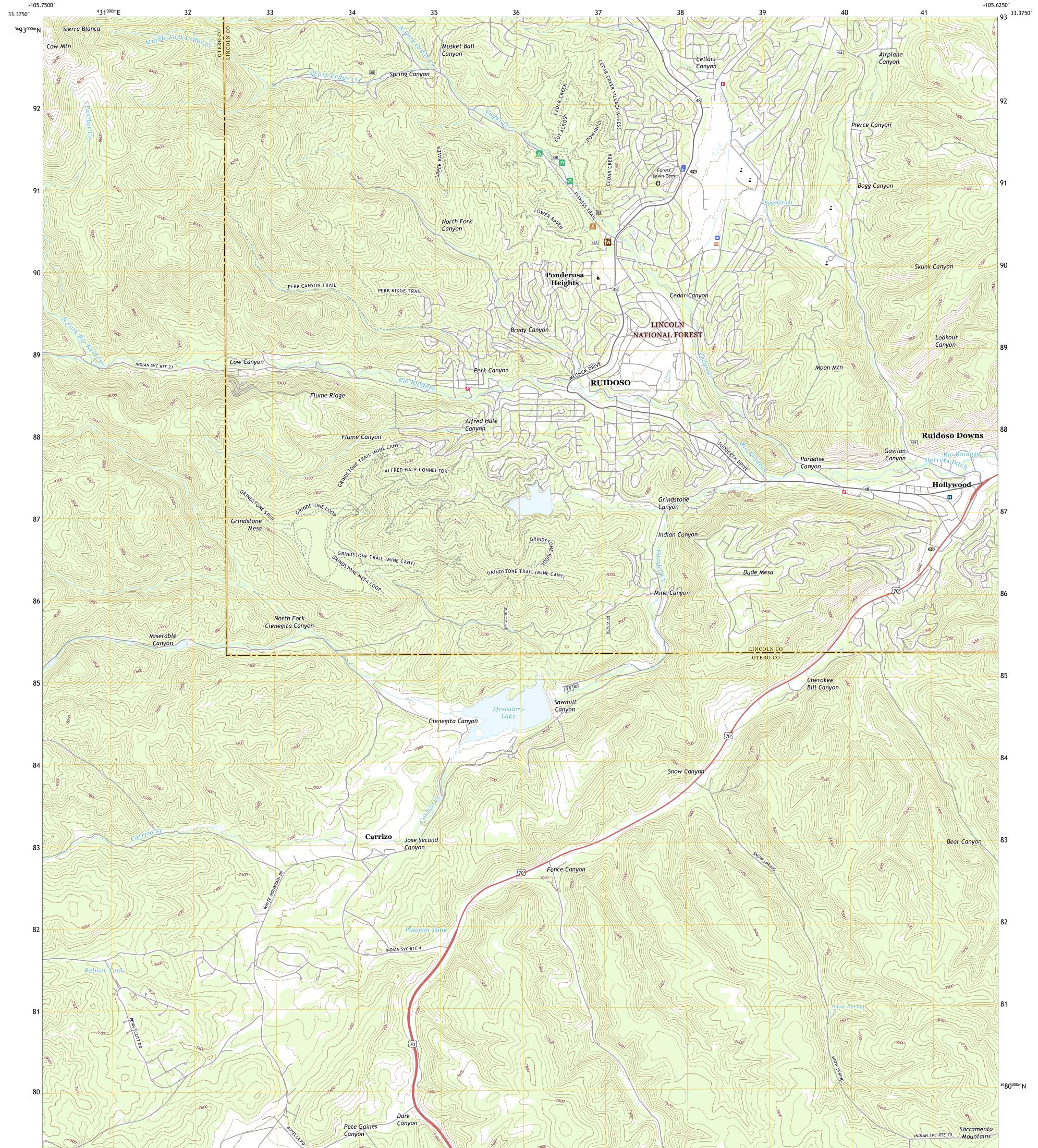


## U.S. DEPARTMENT OF THE INTERIOR U.S. GEOLOGICAL SURVEY



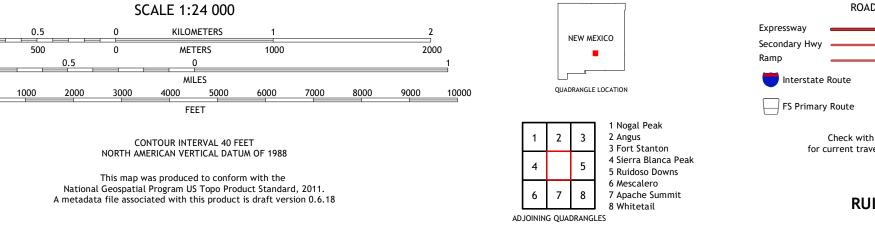
PORTST SERVICE

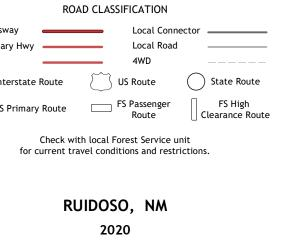
RUIDOSO QUADRANGLE NEW MEXICO 7.5-MINUTE SERIES





Produced by the United States Geological Survey North American Datum of 1983 (NAD83) MN World Geodetic System of 1984 (WGS84). Projection and 1 000-meter grid:Universal Transverse Mercator, Zone 13S 1 0.5 0 000 500 0 GŅ 7°49´ 139 MILS 1000 0 This map is not a legal document. Boundaries may be 0.5 generalized for this map scale. Private lands within government reservations may not be shown. Obtain permission before 0 0°23′ 7 MILS \_\_\_\_ entering private lands. 2000 4000 1000 1000 Imagery......NAIP, May 2016 - August 2016 Roads.....U.S. Census Bureau, 2016 Roads within US Forest Service Lands.......FSTopo Data with limited Forest Service updates, 2013 - 2016 Names.......GNIS, 1980 - 2019 FEET UTM GRID AND 2019 MAGNETIC NORTH DECLINATION AT CENTER OF SHEET GNIS, 1980 - 2019 Hydrography.......GNIS, 1980 - 2019 Contours......National Hydrography Dataset, 2002 - 2019 Contours......Multiple sources; see metadata file 2017 - 2018 Public Land Survey System.......BLM, 2019 Wetlands......BLM, 2019 U.S. National Grid 100,000 - m Square ID DS Grid Zone Designati 13S





## NSN. 7 6 4 3 0 1 6 3 8 4 0 1 3 NGA REF NO. US GS X 2 4 K 3 8 9 0 8