




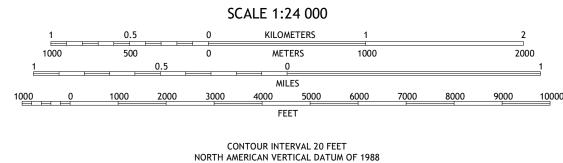
Produced by the United States Geological Survey



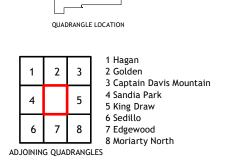
CV

CU

Grid Zone Designation



This map was produced to conform with the National Geospatial Program US Topo Product Standard.



NEW MEXICO

ROAD CLASSIFICATION

Secondary Hwy -

Local Connector —

Local Road