


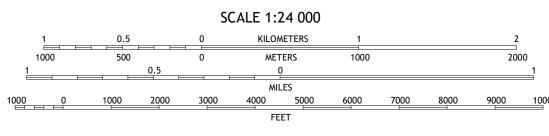


Produced by the United States Geological Survey North American Datum of 1983 (NAD83) World Geodetic System of 1984 (WGS84). Projection and 1 000-meter grid:Universal Transverse Mercator, Zone 13S This map is not a legal document. Boundaries may be generalized for this map scale. Private lands within government reservations may not be shown. Obtain permission before entering private lands.

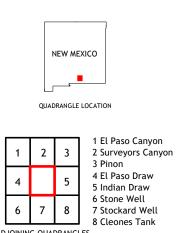
Imagery.... Roads..... Names.....



Grid Zone Designati 13S







ADJOINING QUADRANGLES



Secondary Hwy -

ROAD CLASSIFICATION

US Route

Local Connector _____

State Route

Local Road

4WD