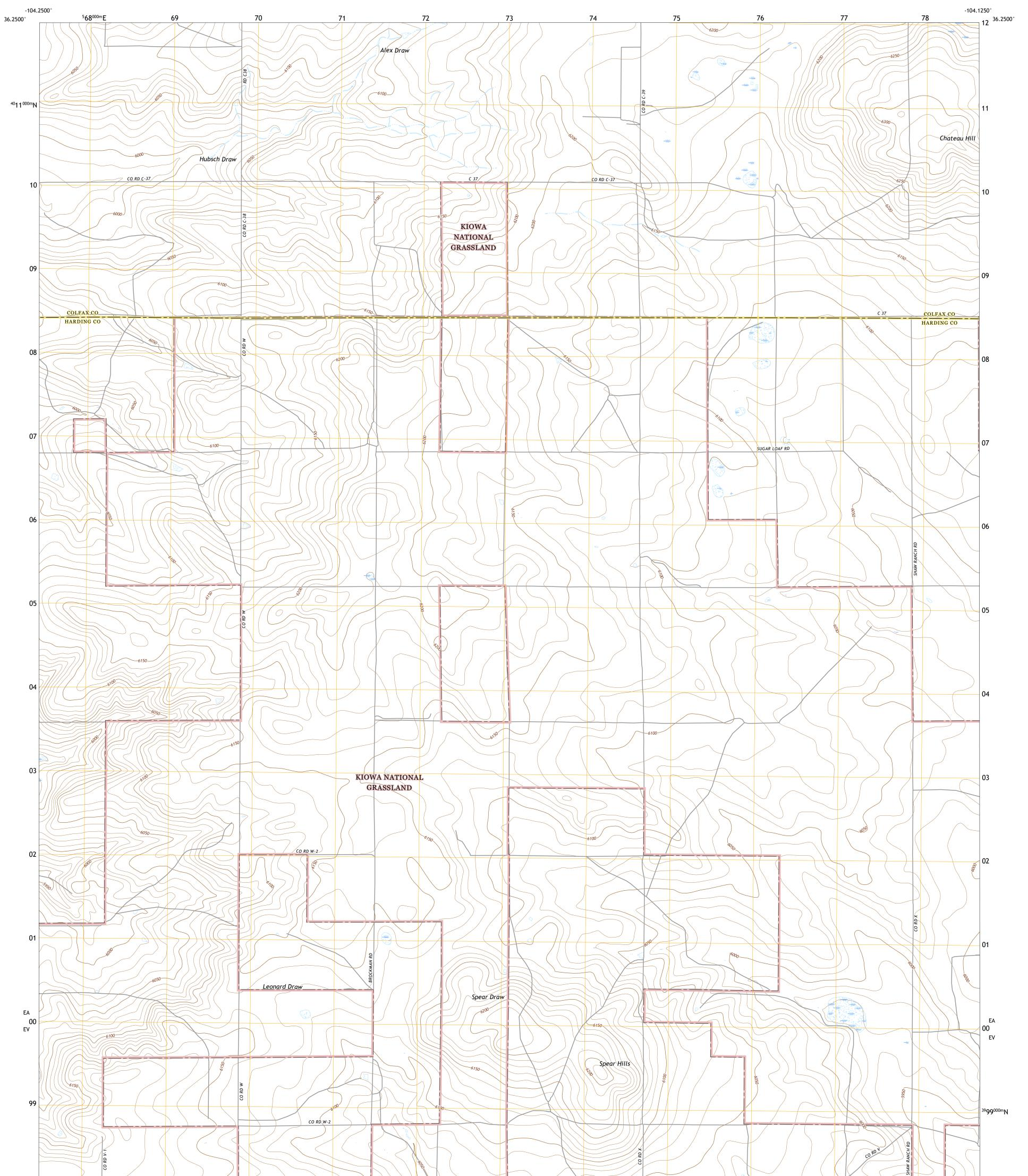


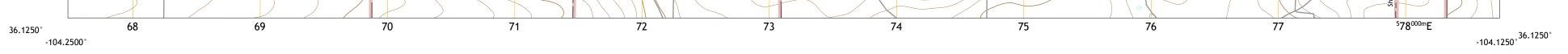
## U.S. DEPARTMENT OF THE INTERIOR U.S. GEOLOGICAL SURVEY

The National Map US Topo

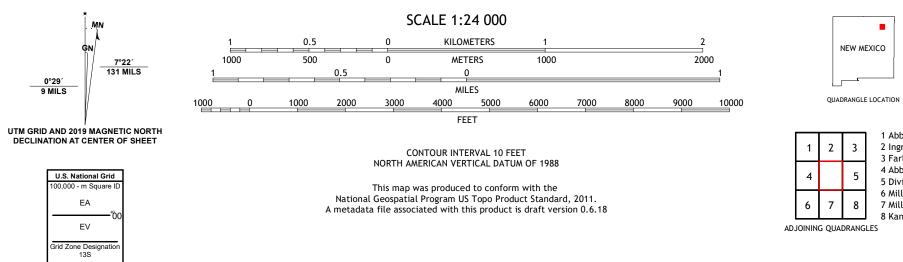
USEST SEPARCE USEST SEPARCE

SPEAR HILLS QUADRANGLE NEW MEXICO 7.5-MINUTE SERIES





Produced by the United States Geological Survey North American Datum of 1983 (NAD83) World Geodetic System of 1984 (WGS84). Projection and 1 000-meter grid:Universal Transverse Mercator, Zone 13S This map is not a legal document. Boundaries may be generalized for this map scale. Private lands within government reservations may not be shown. Obtain permission before entering private lands.





1 Abbott

3 Farley 4 Abbott Lake

5

8

Ĺ.

2 Ingram Lake

5 Divine Lake

6 Mills West

7 Mills East

8 Kansas Valley

