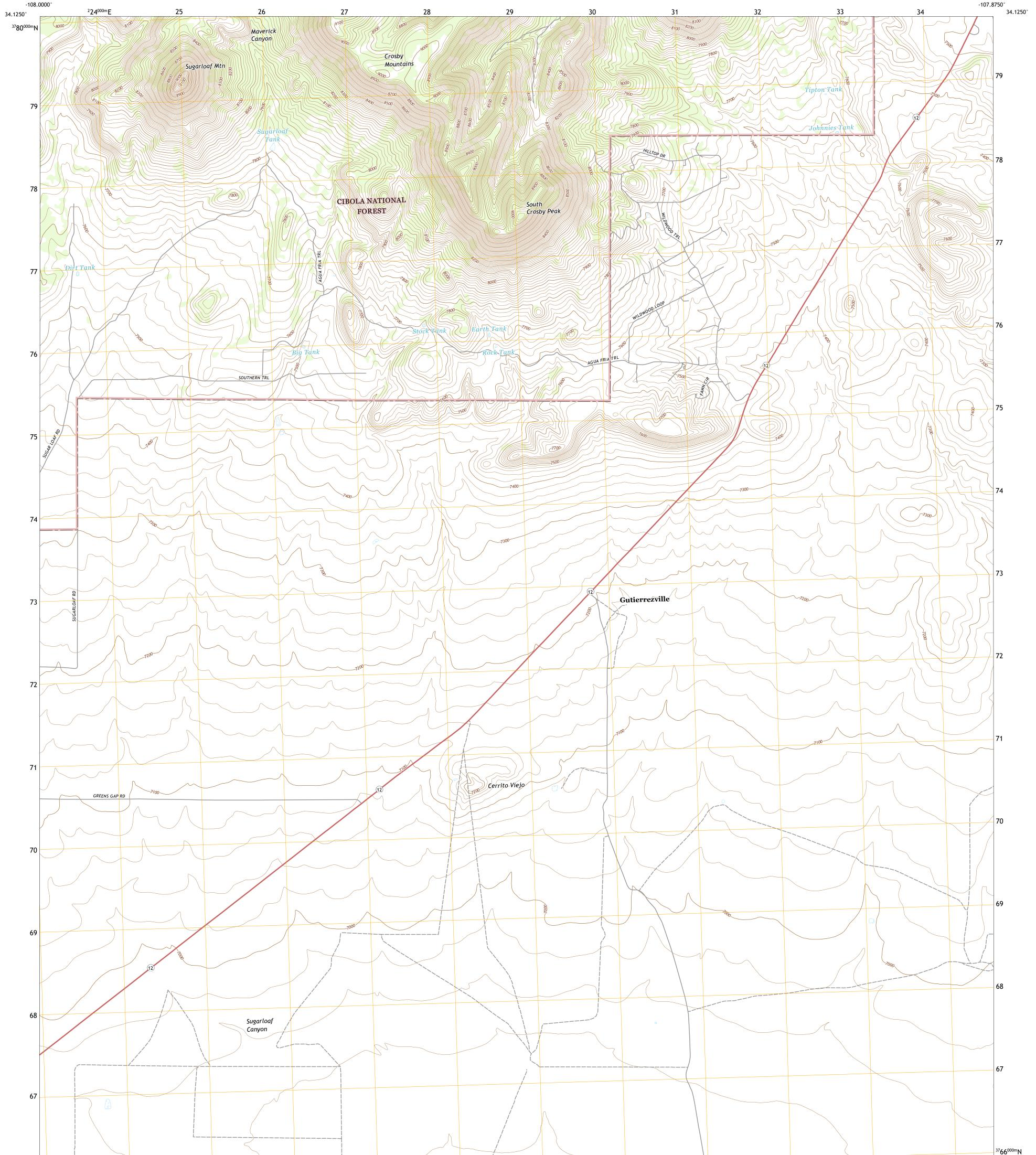




UTS STRIKE

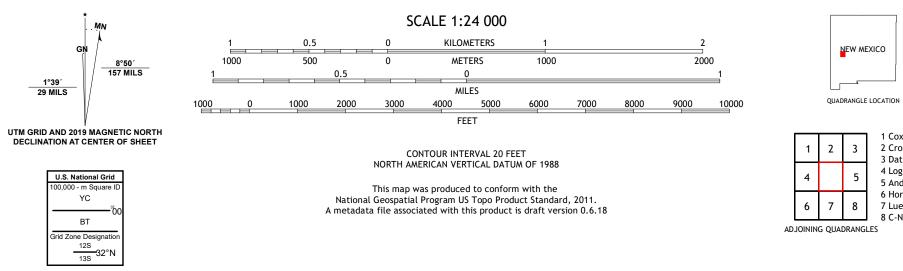
SUGARLOAF MOUNTAIN QUADRANGLE NEW MEXICO - CATRON COUNTY 7.5-MINUTE SERIES

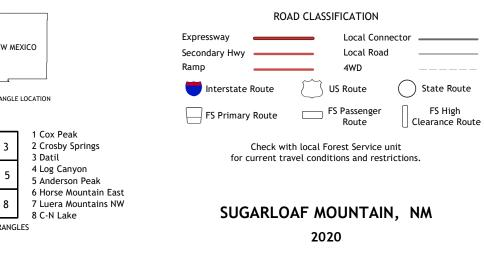




Produced by the United States Geological Survey North American Datum of 1983 (NAD83) World Geodetic System of 1984 (WGS84). Projection and 1 000-meter grid:Universal Transverse Mercator, Zone 12S\13S This map is not a legal document. Boundaries may be generalized for this map scale. Private lands within government reservations may not be shown. Obtain permission before entering private lands.

Imagery......NAIP, June 2016 - August 2016 Roads.....U.S. Census Bureau, 2016 Roads within US Forest Service Lands.......FSTopo Data with limited Forest Service updates, 2013 - 2016 Names......GNIS, 1980 - 1992 Hydrography......Sational Hydrography Dataset, 2005 - 2019 Contours.....Multiple sources; see metadata file 2017 - 2018 Public Land Survey System......BLM, 2019 Wetlands......BLM, 2019





1 Cox Peak

4 Log Canyon

5

8

NSN. 7 6 4 3 0 1 6 3 8 4 2 0 1 NGA REF NO. US GS X 2 4 K 4 3 6 4 4