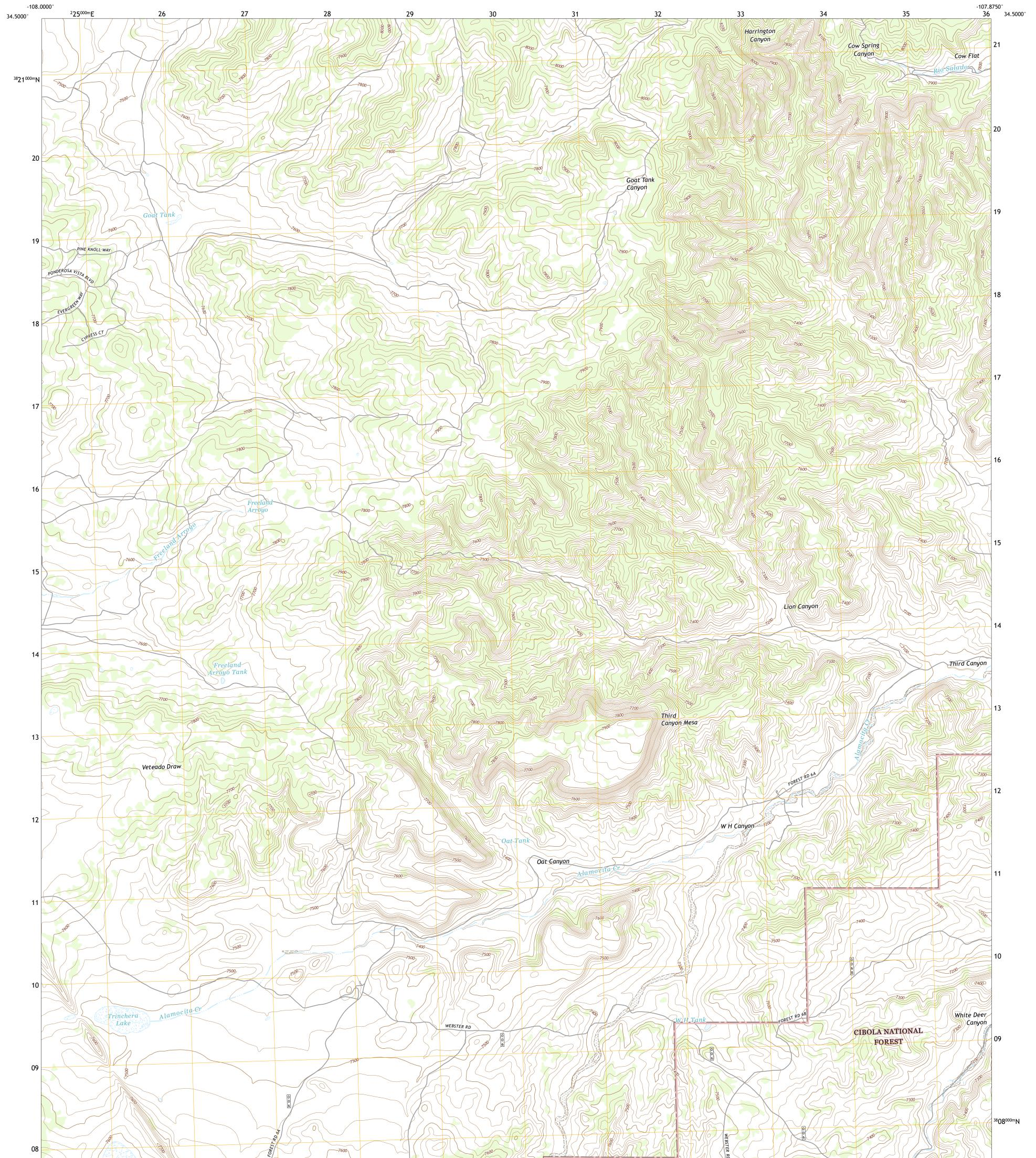


U.S. DEPARTMENT OF THE INTERIOR U.S. GEOLOGICAL SURVEY



UTS STRIKE


THIRD CANYON QUADRANGLE NEW MEXICO - CATRON COUNTY 7.5-MINUTE SERIES

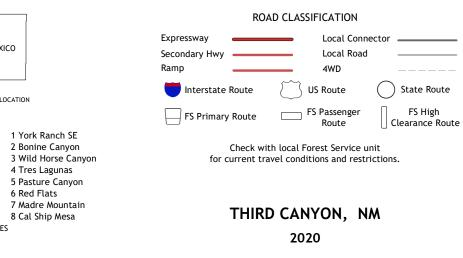




Produced by the United States Geological Survey North American Datum of 1983 (NAD83) World Geodetic System of 1984 (WGS84). Projection and 1 000-meter grid:Universal Transverse Mercator, Zone 12S\13S This map is not a legal document. Boundaries may be generalized for this map scale. Private lands within government reservations may not be shown. Obtain permission before entering private lands.

Imagery......NAIP, June 2016 - August 2016 Roads......U.S. Census Bureau, 2016 Roads within US Forest Service Lands.......FSTopo Data with limited Forest Service updates, 2013 - 2016 Names......GNIS, 1980 - 2018 Hydrography......Sational Hydrography Dataset, 2002 - 2019 Contours.....National Hydrography Dataset, 2000 - 2019 Boundaries.....Multiple sources; see metadata file 2017 - 2018 Public Land Survey System......BLM, 2019 Wetlands......BLM, 2019





6 Red Flats

NSN. 7 6 4 3 0 1 6 3 8 4 2 6 5 NGA REF NO. US GSX24 K 4 4 8 5 2