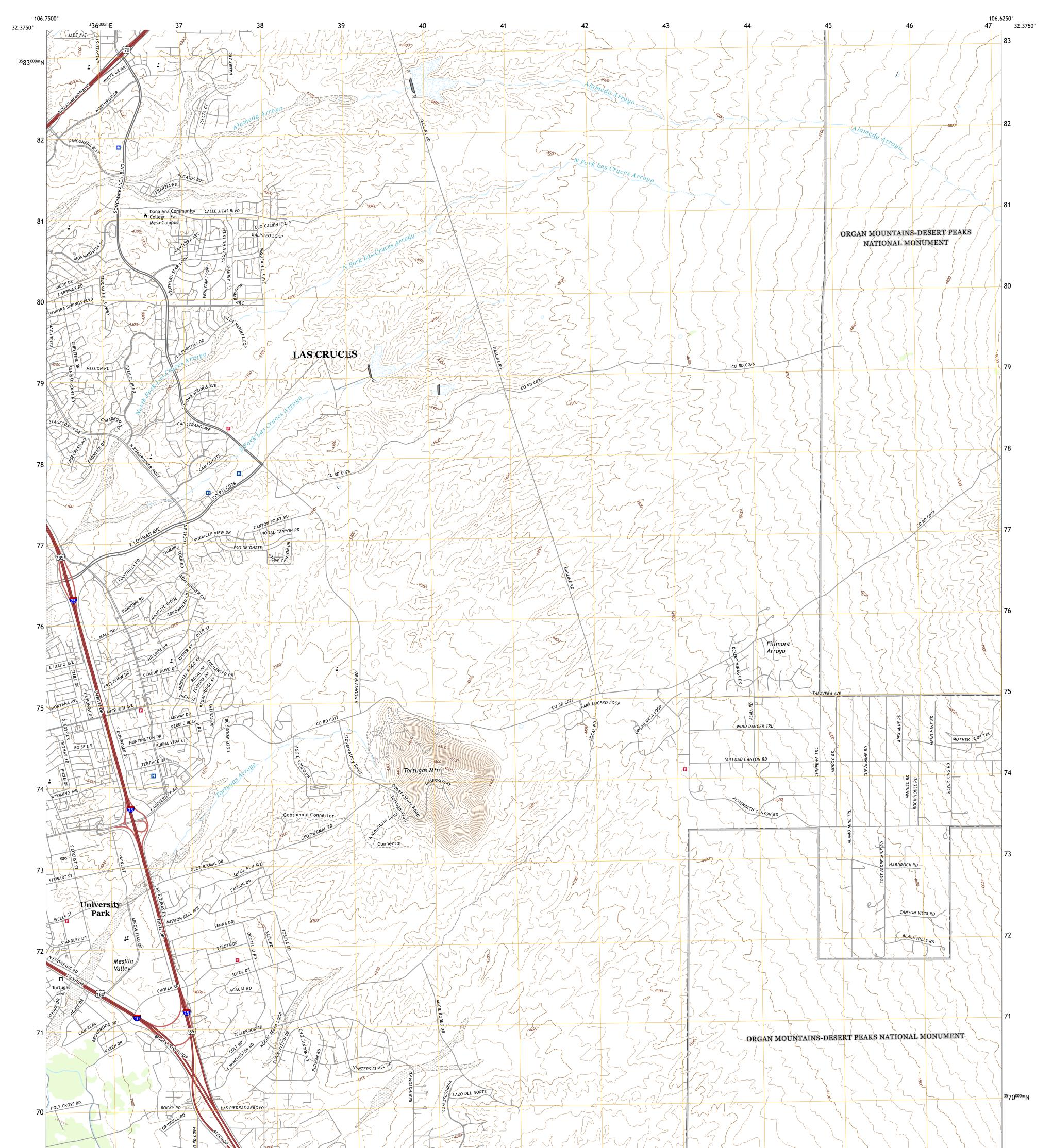
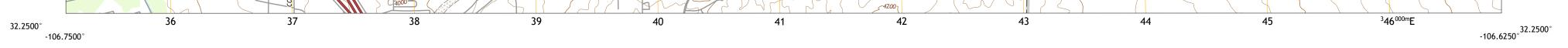


## U.S. DEPARTMENT OF THE INTERIOR U.S. GEOLOGICAL SURVEY



TORTUGAS MOUNTAIN QUADRANGLE NEW MEXICO - DOÑA ANA COUNTY 7.5-MINUTE SERIES





Produced by the United States Geological Survey North American Datum of 1983 (NAD83) World Geodetic System of 1984 (WGS84). Projection and 1 000-meter grid:Universal Transverse Mercator, Zone 13S This map is not a legal document. Boundaries may be generalized for this map scale. Private lands within government reservations may not be shown. Obtain permission before entering private lands.

 Imagery......NAIP, May 2016 - August 2016

 Roads......U.S.
 Census
 Bureau, 2016

 Names......GNIS, 1980 - 2019

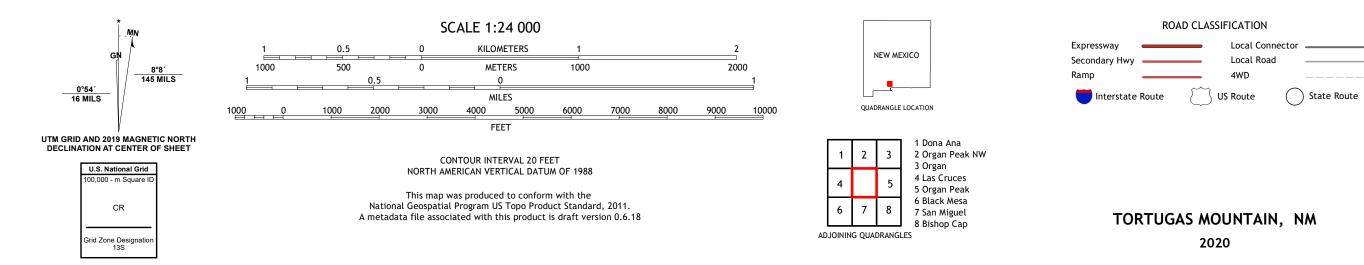
 Hydrography.....National Hydrography Dataset, 2005 - 2018

 Contours.....National Elevation Dataset, 2001

 Boundaries.....Multiple sources; see metadata file 2017 - 2018

 Public Land Survey System......BLM, 2019

 Wetlands.....FWS National Wetlands Inventory Not Available



## NSN. 7 6 4 3 0 1 6 3 8 4 2 9 0 NGA REF NO. US GSX 2 4 K 4 5 4 6 2