



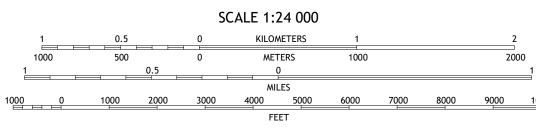


Produced by the United States Geological Survey





Grid Zone Designation



CONTOUR INTERVAL 20 FEET
NORTH AMERICAN VERTICAL DATUM OF 1988

This map was produced to conform with the
National Geospatial Program US Topo Product Standard, 2011.
A metadata file associated with this product is draft version 0.6.18



QUADRANGLE LOCATION

1 Cobert Mesa North
2 Jesus Canyon
3 Dennis Canyon
4 Cobert Mesa South
5 Tub Spring
6 7 8 Fiddler Springs
7 Guy
8 Cuates School

TRAVESSER PARK, NM, CO

ROAD CLASSIFICATION

US Route

Secondary Hwy -

Interstate Route

Local Road

State Route

4WD