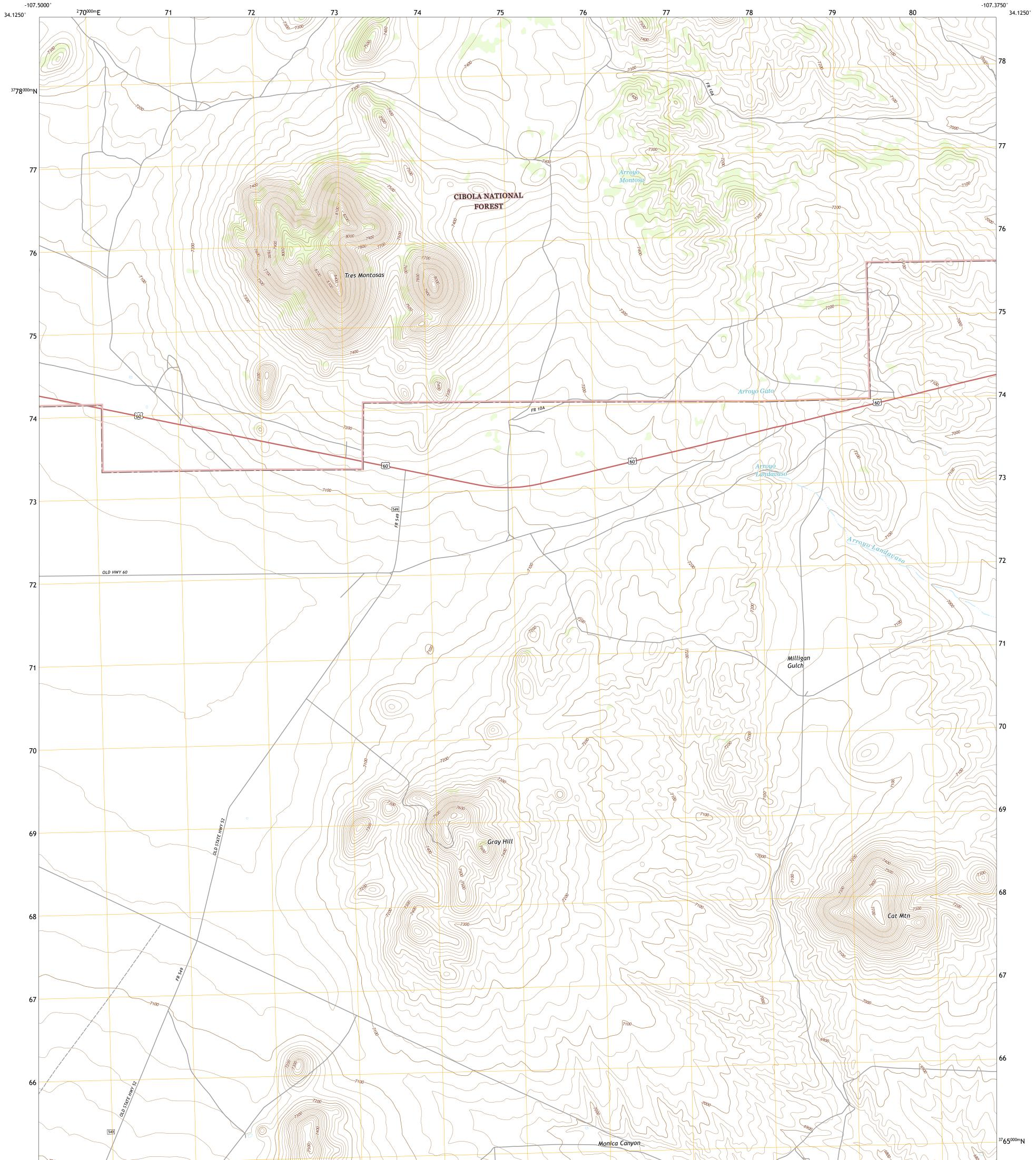


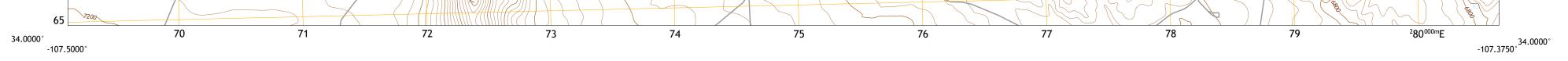
U.S. DEPARTMENT OF THE INTERIOR U.S. GEOLOGICAL SURVEY



UTS STRIKE


TRES MONTOSAS QUADRANGLE NEW MEXICO - SOCORRO COUNTY 7.5-MINUTE SERIES





Produced by the United States Geological Survey North American Datum of 1983 (NAD83) World Geodetic System of 1984 (WGS84). Projection and 1 000-meter grid:Universal Transverse Mercator, Zone 13S This map is not a legal document. Boundaries may be generalized for this map scale. Private lands within government reservations may not be shown. Obtain permission before entering private lands.

Imagery......NAIP, June 2016 - August 2016 Roads.....U.S. Census Bureau, 2016 Roads within US Forest Service Lands.......FSTopo Data with limited Forest Service updates, 2013 - 2016 Names......GNIS, 1980 - 1992 Hydrography......Sational Hydrography Dataset, 2002 - 2019 Contours.....Multiple sources; see metadata file 2017 - 2018 Public Land Survey System......BLM, 2019 Wetlands......BLM, 2019





3 Silver Hill

8 Squaw Peak

NSN. 7 6 4 3 0 1 6 3 8 4 3 0 9 NGA REF NO. US GS X 2 4 K 4 5 6 3 7