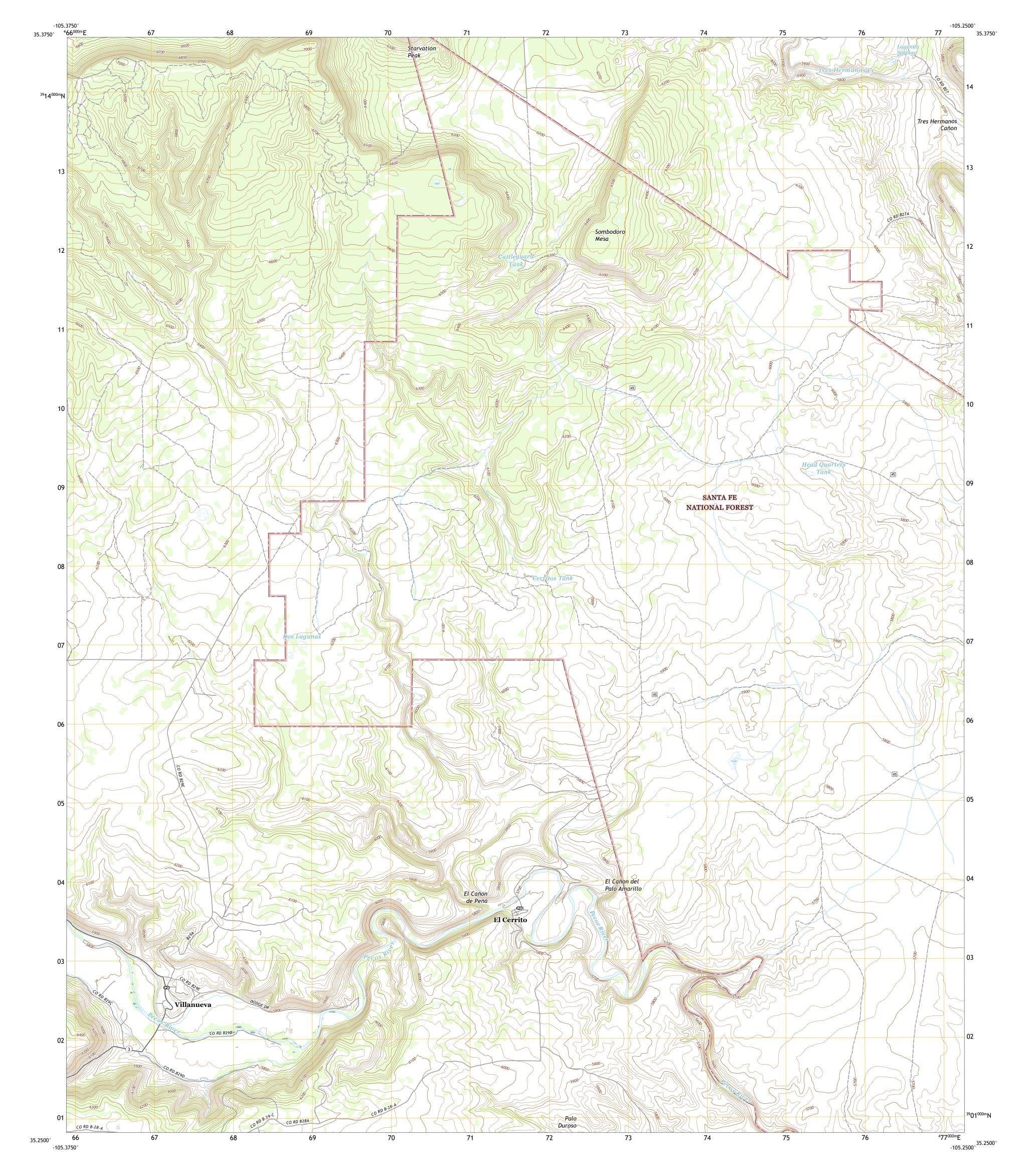


U.S. DEPARTMENT OF THE INTERIOR U.S. GEOLOGICAL SURVEY



UTS STREET

VILLANUEVA QUADRANGLE NEW MEXICO - SAN MIGUEL COUNTY 7.5-MINUTE SERIES



Produced by the United States Geological Survey North American Datum of 1983 (NAD83) World Geodetic System of 1984 (WGS84). Projection and 1 000-meter grid:Universal Transverse Mercator, Zone 13S This map is not a legal document. Boundaries may be generalized for this map scale. Private lands within government reservations may not be shown. Obtain permission before 0°11′ 3 MILS entering private lands.

 Imagery......NAIP, May 2016 - August 2016

 Roads......NAIP, May 2016 - August 2016

 Roads......Naiper Service
 U.S. Census

 Bureau, 2016

 Roads within US Forest Service Lands......FSTopo Data

 with limited Forest Service updates, 2013

 Names......GNIS, 1980 - 2019

 Hydrography.....National Hydrography Dataset, 1899 - 2019

 Contours.....National Elevation Dataset, 2018

 Boundaries.....Multiple sources; see metadata file 2017 - 2018

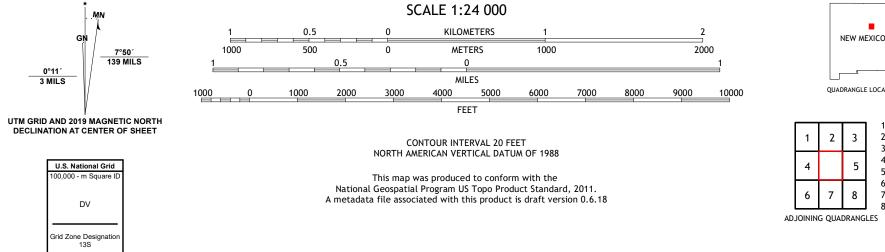
 Public Land Survey System......BLM, 2019

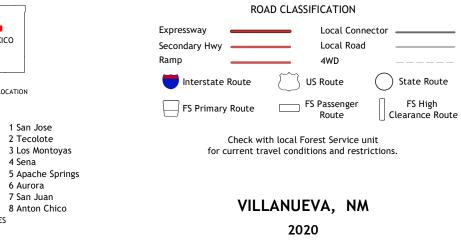
 Wetlands.....FWS National Wetlands Inventory 2009

MN

GŅ

DV





NEW MEXICO

QUADRANGLE LOCATION

5

8

ــــ

1 San Jose

2 Tecolote

6 Aurora

7 San Juan 8 Anton Chico

3 Los Montoyas 4 Sena

NSN. 7 6 4 3 0 1 6 3 8 4 3 7 4 NGA REF NO. US GSX24 K 4 6 9 3 5