

34°00' 108°15'

> Produced by the United States Geological Survey North American Datum of 1983 (NAD83) World Geodetic System of 1984 (WGS84). Projection and 1 000-meter grid: Universal Transverse Mercator, Zone 12S 10 000-foot ticks: New Mexico Coordinate System of 1983 (west Zone) zone)

2 600 000 FEET

756

757

U.S. National Grid

YC


Grid Zone Designation 12S

100,000-m Square ID


1° 34′ 28 MILS

This map is not a legal document. Boundaries may be generalized for this map scale. Private lands within government reservations may not be shown. Obtain permission before entering private lands.

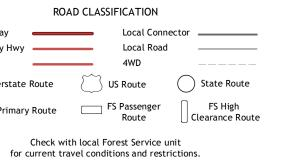
ImageryNAIP, October	2014
Roads U.S. Census Bureau, 2015 -	2016
Roads within US Forest Service LandsFSTopo	Data
with limited Forest Service updates, 2012 -	2016
NamesGNIS,	2016
HydrographyNational Hydrography Dataset,	2014
Contours Dataset,	2000
BoundariesMultiple sources; see metadata file 1972 -	2016
Public Land Survey SystemBLM,	2016
WetlandsFWS National Wetlands Inventory 1977 -	2014



This map was produced to conform with the National Geospatial Program US Topo Product Standard, 2011. A metadata file associated with this product is draft version 0.6.19



763



2017

^{765000m}E

108°07'30"

764

