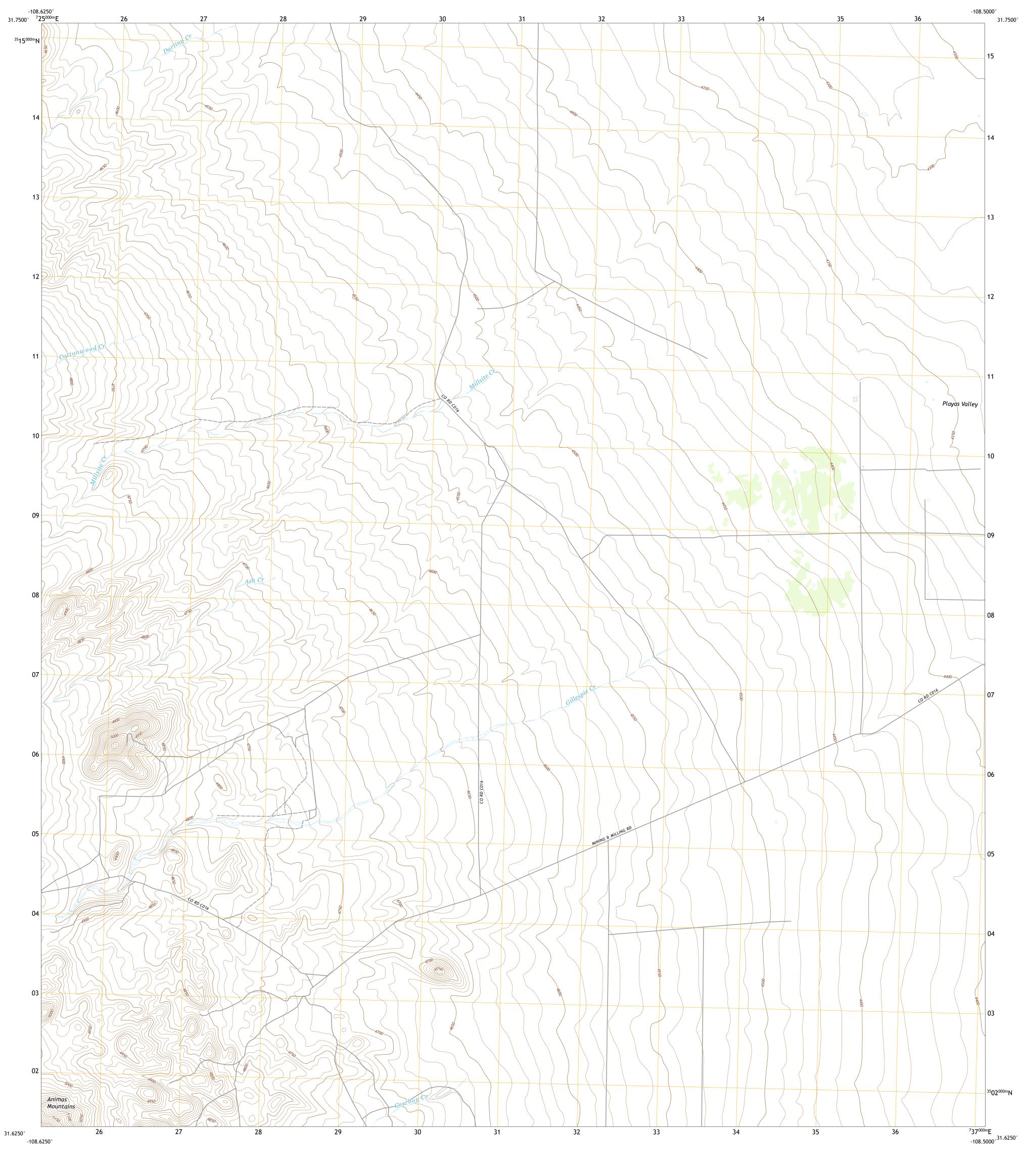
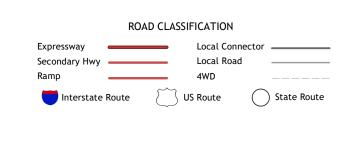

U.S. DEPARTMENT OF THE INTERIOR **U.S. GEOLOGICAL SURVEY** 

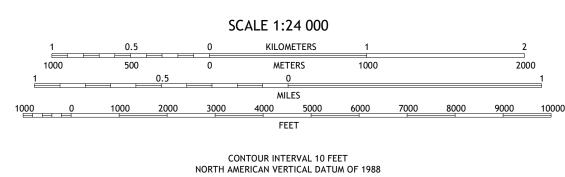




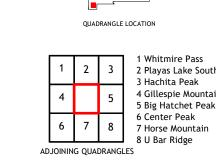




Grid Zone Designati 12R



This map was produced to conform with the National Geospatial Program US Topo Product Standard, 2011. A metadata file associated with this product is draft version 0.6.18



NEW MEXICO